

Green to Cedar Rivers Trail North Segment Community Meeting January 11, 2017

King County



Your Big Backyard







AGENDA

1. Welcome & Introductions

- 2. Agenda & Meeting Ground Rules
- 3. Orientation & Background
- 4. North Segment Project Scope
- 5. Community Input
- 6. Wrap-up & Next Steps







AGENDA

- 1. Welcome & Introductions
- 2. Agenda & Meeting Ground Rules
- 3. Orientation & Background
- 4. North Segment Project Scope
- 5. Community Input
- 6. Wrap-up & Next Steps







AGENDA

- 1. Welcome & Introductions
- 2. Agenda & Meeting Ground Rules
- 3. Orientation & Background
- 4. North Segment Project Scope
- 5. Community Input
- 6. Wrap-up & Next Steps



King County Parks

Mission

Steward, enhance and acquire parks to inspire healthy communities.

Vision


Parks, trails, and natural lands for all, sustained with the cooperative efforts of our community.



King County's Regional Trails System

One of the nation's most extensive multi-use trail networks

- 175 miles of trails
- Bothell to Auburn
- Seattle to the Cascade Mountains



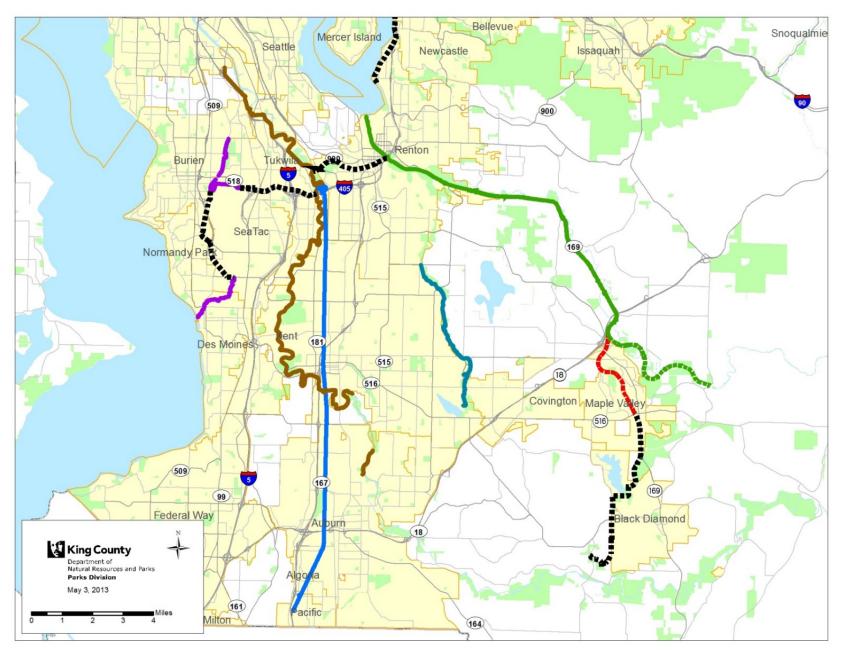
Regional Trails Vision

- 300 miles
- Connecting 30 cities and 4 counties

Trails connect people to ...

- ✓ nature
- \checkmark recreation
- ✓ healthier lifestyles
- ✓ alternative ways to get around region

Regional Trails in South King County





Why Regional Trails?

- **Promote active recreation** for health and well-being
- **Expand access** for all ages and abilities
- Ensure safety for trail visitors
- **Build community** as gathering space and destination
- **Promote economic benefits** (e.g. trailside businesses, property values)
- Enhance environmental sustainability



Once completed...

- 11 mile-long trail
- Cedar River Trail to Flaming Geyser State Park
- Connecting people to nature, schools, government centers, neighborhoods, businesses
- Weaving through exceptional landscape of rivers, lakes and natural areas



Trail History

- Historic railroad corridor between Maple Valley and Lake Sawyer
- King County acquired the corridor in 1990s
- King County developed interim soft surface trail to allow for public use



Trail History

- Local area experiencing:
 - rapid population growth
 - traffic congestion
- Increased need for different types of recreation opportunities











Green to Cedar Rivers Trail

Trail History

- 2012 Feasibility Study
- Partnered with Maple Valley, Black Diamond, Covington

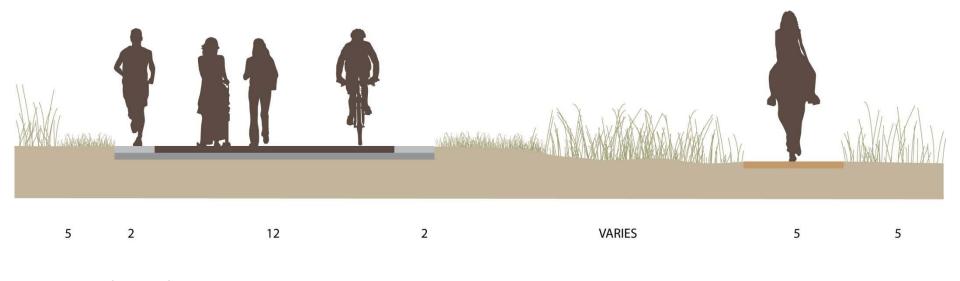


Project History

- > 2014-2019 Parks Levy:
 - funded design and development of trail
- > 2015 preliminary work:
 - Stakeholder group input
 - Inventory work
- 2016 Project delayed
- 2017 Design commences

Preferred Trail Standard

Paved, shared-use trail with soft shoulders and accessory soft-surface trail



Sample trail cross-section. Numbers indicate width in feet.



Key Considerations in Trail Design

- **Safety**, follow professional design guidelines
- ADA requirements
- Increase access for multiple trail activities
- Appropriate facility for current and anticipated future volumes of use
- Feasibility and cost effectiveness to maintain



Key Findings from 2015 Engagement Design Requests

- Works for a diverse mix of users
- Maintains natural look and feel
- Connects to local communities through a variety of access points
- Provides a safe and enjoyable experience



Key Findings from 2015 Engagement Design Challenges

- Maintaining rural character
- Providing ADA accessibility
- Widening trail near Lake Wilderness
- Managing conflicts among users, esp competition for soft surface trails
- Addressing potential environmental concerns (e.g. runoff, water quality and slope erosion)

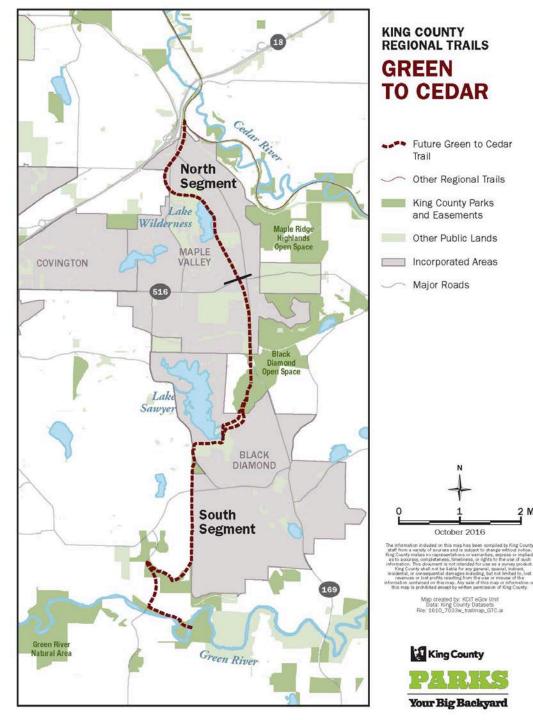






AGENDA

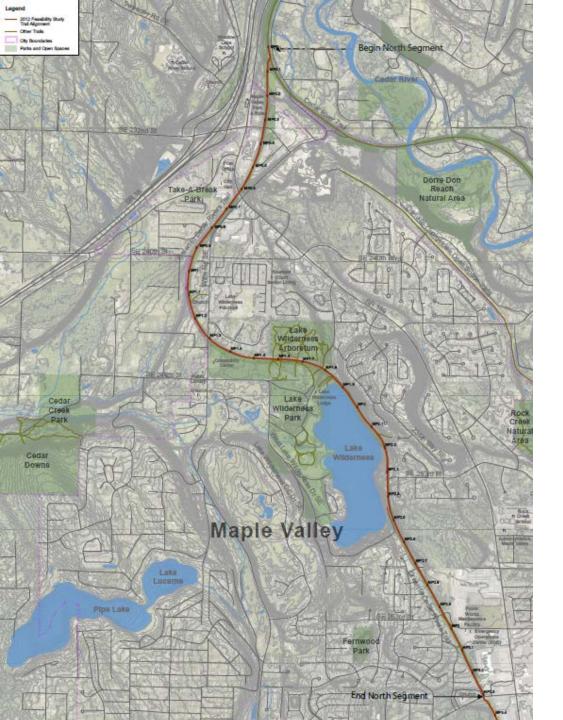
- 1. Welcome & Introductions
- 2. Agenda & Meeting Ground Rules
- 3. Orientation & Background
- 4. North Segment Project Scope
- 5. Community Input
- 6. Wrap-up & Next Steps



2 Miles

G2C Trail

- 11 mile-long corridor
- Travels through
 Maple Valley, Black
 Diamond, and
 unincorporated King
 County
- Intersects with Cedar River Trail
- Connects schools, parks, businesses, churches



North Segment

- 3 miles
- Start: Cedar River Trail
- End: SE Kent-Kangley Rd
- Project features:
 - Benches
 - Native plants
 - Viewpoints
 - Signage
 - Kiosks

G2C Trail Project Timeline



SOUTH SEGMENT









AGENDA

- 1. Welcome & Introductions
- 2. Agenda & Meeting Ground Rules
- 3. Orientation & Background
- 4. North Segment Project Scope
- **5. Community Input**
- 6. Wrap-up & Next Steps



Key Findings from 2015 Engagement Design Requests

- Works for a diverse mix of users
- Maintains natural look and feel
- Connects to local communities through a variety of access points
- Provides a safe and enjoyable experience







AGENDA

- 1. Welcome & Introductions
- 2. Agenda & Meeting Ground Rules
- 3. Orientation & Background
- 4. North Segment Project Scope
- 5. Community Input
- 6. Wrap-up & Next Steps



Thank You! www.kingcounty.gov/greentocedartrail