APPENDIX N

Water Rights

APPENDIX N

TABLE N-1: WATER RIGHTS CERTIFICATES

Seniority	Priority Date	Record Number	Name	Purpose(s)	Qi	Qa
	6/22/1939	S1-*04884CWRIS	Eureka Navy Coal Company	Mining (coal washing)	0.2	NQ
1/31/1946 8/23/1946 8/5/1947 8/23/1946		S1-*06885CWRIS	Fred R. Elder	Domestic Supply	0.02	NQ
		S1-*07401CWRIS	Hugh H. Benton Jr. & Patience Benton, John J. Kennett & Della Trethewey	Domestic Supply	0.2	NQ
lost	6/5/1947	6/5/1947 S1-*07861CWRIS Frank S. Fisher		Domestic Supply	0.005	NQ
≥	8/17/1949	S1-*09013CWRIS	Lawrence G. Garner	Domestic Supply, Fish	0.01, 1.99	NQ, NQ
^	8/22/1949	S1-*09022CWRIS	(King Co. Water District No. 66) City of Black Diamond	Power	2.93	NQ
	3/9/1959	S1-CV2P571	Adoll B. Englund	Irrigation, Fish	0.256	NQ
V I	5/25/1959	S1-*15475CWRIS	Adoll B. Englund	Irrigation, Fish	0.15	30
Ÿ	8/23/1966	G1-*08270CWRIS	Don Walker (#2)	Domestic Supply	8 gpm	1
ے	4/15/1968	S1-00506C	City of Black Diamond	Municipal Supply	8	551
Most Junior	7/10/1968	G1-*09584CWRIS	Howard F. & Dolly McKee, Clarence & Anne Harris	Domestic Supply	20 gpm	2
los	9/25/1968	S1-*21247CWRIS	Palmer Water Association	Domestic Supply	0.07	5
_	6/6/1980	++	Green River Instream Flows	Instream Rule	++	++
	11/4/1981	G1-*23912CWRIS	Washington State Parks and Recreation	Domestic Supply, Fire	100 gpm	7

Qi = Instantaneous Quantity (cubic feet per second for surface water, gallons per minute (gpm) for groundwater)

TABLE N-2: WATER RIGHT CLAIMS

Source	Claim 1 st Use	Record Number	Name	Purpose(s)	Qi (claimed)	Qa (claimed)
Groundwater	March 1960	G1-031090CL	Weiks, Richard C	Domestic Supply	28 gpm	32
Surface Water	SFCL	S1-042884CL	Elder, Robert D	Domestic Supply	Not Stated	Not Stated
Surface Water	SFCL	S1-086036CL	Sardarov, Matt D	Domestic Supply	Not Stated	Not Stated
Surface Water	SFCL	S1-086418CL	Manson, John	Irrigation	Not Stated	Not Stated
Surface Water	SFCL	S1-161580CL	Quinill, R. S. et al.	Domestic, Irrigation, Stockwatering	Not Stated	Not Stated
Surface Water	Not Reported	S1-161581CL	Quinill, R. S. et al.	Domestic Supply, Irrigation	0.10	12

SFCL = Short Form Claim; does not include month/year of first use.

Qa = Annual Quantity (acre feet per year)

NQ = No quantity assigned

⁺⁺ See 173-509 WAC for more information

C	ERT	IFICATE	RECORI	No	13	PAGE	No	6028-A	
STATE	OF	Washi	NGTON,	COUNTY	OF	Kin	g		

Certificate of Ground Water Right

This Is To Certify That	DON WALKER
	Palmer, Washington , has made proof
1 10	partment of Water Resources of Washington, of a right to the use of
	11
located within NWLSWLSW	
Sec. 11 , Twp. 21	N., R. 7 E. W.M.,
for the purpose of domestic	supply
under and subject to provision	s contained in Ground Water Permit Noissued by the De-
	and that said right to the use of said ground waters has been perfected
in accordance with the laws o	f Washington, and is hereby confirmed by the Department of Water
Resources of Washington and	entered of record in Volume 13 at page 6028-A ;
that the right hereby confirmed	dates from August 23, 1966; that the quantity of ground
water under the right hereby o	confirmed for the purposes aforesaid, is limited to an amount actually
beneficially used for said purp	oses, and shall not exceed 8 gallons per minute; 1 acre-foot
per year, for domestic su	oply continuously during entire year.
Special provisions required	d by the Department of Water Resources:
A description of the lands	s to which such ground water right is appurtenant:
That part of SWESWE, Sec.	11, T. 21 N., R. 7 E.W.M. lying northerly of the right-of-
	water aforesaid hereby confirmed is restricted to the lands or place of provided in Sections 6 and 7, Chapter 122, Laws of 1929.
	water right is specifically subject to relinquishment for nonuse of water
WITNESS the seal and sig	nature of the Assistant Director, Division of Water Management, Depart-

Assistant Director
Division of Water Management
Department of Water Resources

April

day of..

O.K. A

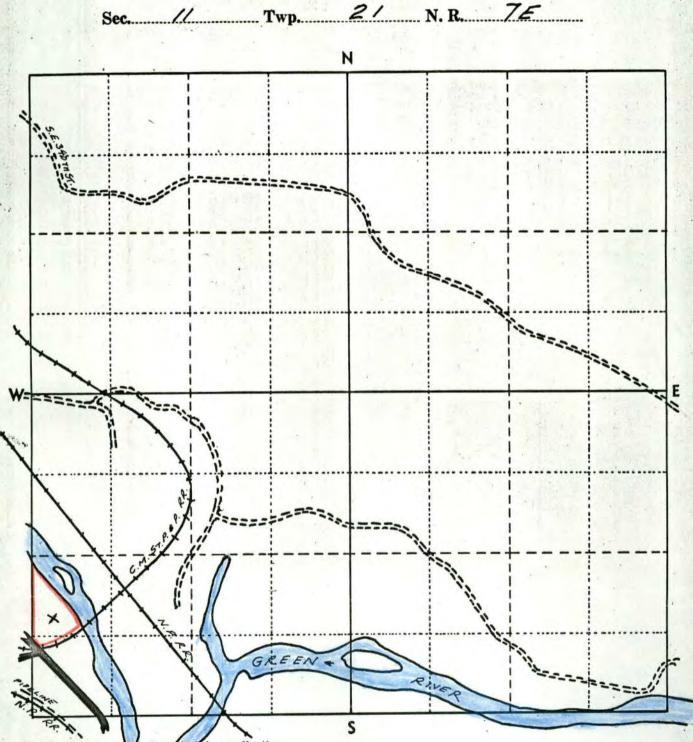
ment of Water Resources affixed this.

	Ground Water Permit No
	CERTIFICATE OF GROUND WATER RIGHT
	Recorded in the Department of Water Resources, Olympia, Washington, in Book
	Noof Ground Water Right
	Certificates, on page, on the
	19
	STATE OF WASHINGTON,
	County of
	duly recorded by me in Volume
	of Book of Water Right Certificates, at
	page, on theday of
	, 19
The part of the same and the	STATE PRINTING PLANT OLYMPIA, WASH.



Progress Sheet—Ground Water Application

3-1-68 pa Don Walker P. O. Box 74 Palmer, Washington 98048 Assigned to...... NAME 6028 CERT. NO. G. W. APPLI, NO. PERMIT NO. AMENDED CANCELLED Application received August 23, 1966 Initial \$10.00 fee received August 23, 1966 Statement of additional examination fee \$______ Sent______ Received_____ TEMPORARY PERMIT: Approved by Issued Date The Notice sent 9-7-66 PUBLICATION: O.K.'d by..... Protests Filed Affidavit received and checked 12-19-66 Time expired 1-9-67 Amended notice sentAffidavit received Time expires DEPT. OF GAME REPORT. EXAMINATION Made 10-11-66 1-24-67 by PAE DA Statement of permit fee sent 2-6-67 Amount \$ -7768 ISSUED 2-24-67 PERMIT NO. BEGINNING OF CONSTRUCTION: Notice sent Started Filed #9 Extension fee \$_____ Extended to____ Extended to WELL DRILLER'S REPORT: Sent 9-7-66 Filed 9-9-68 COMPLETION OF CONSTRUCTION: Notice sent Completed Filed 4 April 1968 \$2,00 extension fee Extended to PROOF OF APPROPRIATION: Sent 2-21-67 Filed \$2.00 extension fee Extended to Statement of certificate fee sent 2-27-67 \$ 5,00 Received CERTIFICATE OF GROUND WATER RIGHT NO. 6028 A ISSUED 4-8-68



1. Outline proper described in application.

Outline property described in application.
 Show by a cross (a) the location of point of diversion (surface water source) or point of withdrawal (ground water source). For ground water applications, show by a circle (O) the locations of other wells or works within a quarter of a mile.

3. Indicate traveling directions from nearest town.

Scale: 1 inch = 800 feet (each small square = 10 acres)

E S Outline property described in application. Show by a cross (X) the location of point of diversion (surface water source) or point of withdrawal (ground water source). For ground water applications, show by a circle (O) the locations of other wells or works within a quarter of a mile. 3. Indicate traveling directions from nearest town. Scale: 1 inch = 800 feet (each small square = 10 acres)

Report of Examination on Ground Water

Name Don	Walker		Address P. C). Box 74,	Palmer, Washington
Type of works	a well		Dimensions	6" x 188	!
Progress of w	orks Complet	e and in use			
Quantity					acre-feet per
Legal sub. WLSW	₽SW₽Sec. 11	Twp. 21 N.	Rge. 7 E.	County	King
Use domestic	supply				
Irrigation-acr	eage: Present]	Planned	Fe	easible
Municipal: P	opulation		as of		
Industrial					
			ione		
Other water right	ts appurtenant to	this land			
Other water right	ts appurtenant to	this land N	one ams Green Ri	ver, east	
Other water right	ts appurtenant to	gs, wells, or stre	one ams Green Ri	ver, east	100 feet
Other water right Proximity to exis Area Approved for	ts appurtenant to	gs, wells, or stre Sub-area RECOM	one ams Green Ri	zone	100 feet

Signed at Olympia, Washington this 3 day of February, 1967.

DEAN WOOD, Engineer Division of Water Resources

WATER WELL REPORT STATE OF WASHINGTON

Application No. 8270

Permit No. ... 7768

(1) OWNER: Name Don Walker	Address Palmer Wash	
(2) LOCATION OF WELL: County King	NWY4 SW 14 Sec // T 2/ N	R7E WM
Bearing and distance from section or subdivision corner 175 E, \$800		
(3) PROPOSED USE: Domestic M Industrial Municipal	(10) WELL LOG:	
Irrigation Test Well Other	Formation: Describe by color, character, size of material and show thickness of aquifers and the kind and nature of the m	l structure, and
(4) TYPE OF WORK: Owner's number of well (if more than one) New well	stratum penetrated, with at least one entry for each change	e of formation.
(5) DIMENSIONS: Diameter of well inches. Drilled ft. Depth of completed well ft.		
(6) CONSTRUCTION DETAILS: Casing installed: "Diam. from ft. to 187 ft. Threaded "Diam. from ft. to ft. Welded "Diam. from ft. to ft.	No log available.	
Perforations: Yes No		
Screens: yes No		
Gravel packed: Yes \ No \ Size of gravel: Gravel placed from ft. to ft. Surface seal: Yes \ No \ To what depth? ft. Material used in seal \ A \ A \ A \ A \ A \ A \ A \ A \ A \		
(7) PUMP: Manufacturer's Name STA - Rite Type: STAGE SUL HP		
(8) WATER LEVELS: Land-surface elevation above mean sea level		
(9) WELL TESTS: Drawdown is amount water level is lowered below static level Was a pump test made? Yes No If yes, by whom?	Work started, 19 Completed	, 19
Yield: gal./min. with ft. drawdown after hrs.	WELL DRILLER'S STATEMENT:	
Recovery data (time taken as zero when pump turned off) (water level measured from well top to water level) Time Water Level Time Water Level Time Water Level	This well was drilled under my jurisdiction and true to the best of my knowledge and belief. NAME (Person, firm, or corporation) (Type	or print)
Date of test	Address Willey Wash	£
Date of test Bailer test gal./min. with ft. drawdown after hrs. Artesian flow g.p.m. Date	[Signed](Well Driller)	***************************************
Temperature of water	License No Date	, 19

CERTIFICATE RECORD No. 13 PAGE No. 6391-A

STATE OF WASHINGTON, COUNTY OF KING

Certificate of Ground Water Right

Issued in accordance with the provisions of Chapter 263, Laws of Washington for 1945, and amendments thereto, and the rules and regulations of the Department of Water Resources thereunder.

THIS IS TO CERTIFY That HOWARD F. & DOLLY MCKEE & CLARENCE & ANNE HARRIS
Palmer, Washington , has made proof
the satisfaction of the Department of Water Resources of Washington, of a right to the use of the ground waters of a well
ocated within SEINEISEL
ec. 10 Twp. 21 N., R. 7 E. W.M.,
or the purpose of Domestic supply
artment of Water Resources and that said right to the use of said ground waters has been perfected a accordance with the laws of Washington, and is hereby confirmed by the Department of Water Resources of Washington and entered of record in Volume 13 at page 6391-A; that the right hereby confirmed dates from July 10, 1968; that the quantity of ground water under the right hereby confirmed for the purposes aforesaid, is limited to an amount actually beneficially used for said purposes, and shall not exceed 20 gallons per minute, 2 acre-feet special provisions required by the Department of Water Resources:
A description of the lands to which such ground water right is appurtenant:

A description of the lands to

That part of the EtSEt of Sec. 10, T. 21 N., R. 7 E.W.M. lying (a) westerly of the thread of the Green River, (b) easterly of the right-of-way of King County Road No. 1449, (c) northerly of a line running south 67°55'37" west from a point 1317.385 feet north from southeast corner of said section, and (d) southerly of a line which begins at a point north 1317.385 feet; thence south 67°55'37" west 386.41 feet; thence north 18°16'21" west 445 feet from said southeast corner and runs north 67° 13'09" to said thread of Green River.

The right to the use of the water aforesaid hereby confirmed is restricted to the lands or place of use herein described, except as provided in Sections 6 and 7, Chapter 122, Laws of 1929.

This certificate of ground water right is specifically subject to relinquishment for nonuse of water as provided in Section 18, Chapter 233, Laws of 1967.

WITNESS the seal and signature of the Assistant Director, Division of Water Management, Department of Water Resources affixed this 9th day of April , 1969

> Hen H. Fue Assistant Director Division of Water Management Department of Water Resources



CER	TIFICATE OF (WATER RIGI	
Record	ed in the Departm	nent of Water
Resource	s, Olympia, Washin	ngton, in Book
No	of Ground	l Water Righ
Certificat	es, on page	, on the
	1	
	day of	
19 STATE OF	Washington,	ss.
STATE OF		ss.
STATE OF County of	Washington,	ss. s received and
STATE OF County of I certify duly reco	Washington, fthat the within wa	s received and
STATE OF County of I certify duly reco	Washington, f that the within was rded by me in Volu	ss. s received and ume

STATE PRINTING PLANT

STATE OF WASHINGTON DEPARTMENT OF CONSERVATION DIVISION OF WATER RESOURCES

WELL LOG

Driller Record by Driller's Record Source

Location State of WASHINGTON

King County

Area

Map

 $_{1/4}$ SE $_{1/4}$ sec 10 $_{\mathrm{T}}$ 21 $_{\mathrm{N.R}}$

Drilling Co Stimson Drilling

Address 15404 - 40th. Ave So. Seattle, Wa.98188

7 E W

Method of Drilling Cable

Date Oct. 24

Owner C. E. Harris Address Box 140 Palmer

Land surface, datum

Turn up

ft above below

Date October 541 SWL

Dims 6"x 80' , 1967

Diagram of Section

(Transcribe driller's terminology literally but I araphrise as necessary in parentheses If material water bearing so state and record static level if reported. Give depths in feet below land surface datum unless otherwise indicated. Correlate with stritigraphic column if feasible Following log of materials list all easings perforations scieens etc.)

Domestic Supply		
Top soil	0	3
Clay soft, sand & gravel	3	12
Till & Bolders	12	31
Till (soft)	31	44
Clay sand & gravel	44	50
T111	50	59
Screen installed from 76'6"		
to 80'		
Surface sealed with bentonite		
& mud.		
Yield 40 gpm with 4 ft		
drawdown after 3 hrs. Oct 24	, 1967	
Pump 1 h p jet submersible		
	4	

Sheet

of

sheets

STATE OF WASHINGTON DEPARTMENT OF ECOLOGY

CERTIFICATE OF WATER RIGHT

HORITY DATE		APPLICATION		PERATIFICATIONS	er 263, Laws of Washin of the Department of I	cology.)	
Vovember 4, 1	981	G1-	23912	G1-239		G1-239	12C
'a		AND DOOR					
ASHINGTON ST			ICITY)	22104.	(STATE)		(ZIP CODE)
150 Cleanwat			Olympia		(STATE) Washingt		98504
t a right to the object to the pr	use of the ovisions col s has been	public wate ntained in to perfected in Leology an	rs of the State he Permit issue n accordánce wi nd ontered o <u>f</u> re	of Wastington d by the Depar ith the laws of <u>cord</u> as shown	he satisfaction of as herein defined tment of Ecolog the State of Was	l, wid under V and that	r and specificall
eli		Р	UBLIC WATER TO	BE APPROPRIAT	ED		
allary ("Fire Suger	ACT SATIRS)						
MANGON CIPET	TRACCOND	7:1	XIII. M GALLONS PI	I. MINUIL	A'AY:MUM AC	7.0	AR
roup donest i	C supply	ard recrea	ition - conti	inuously			
ire protection		veslevl		· · · · · - · · · · - · - · - · - · - ·			
							
					n a se		
			SARLE OF DIVE	PSIOSE STATISTA			
De icet senti	2010 0 2						
					·		
			-				· -
A. 2	- slitted st					ra, -1 tr r	
2.5102			10	21	7 1	9	King
	₆₃	<u></u>	RECORDED	LATTED Proces	CE LALOCADDIO		
							
	LEGA	n Dësditte i	ion of Proper	I A OMANIICHE	ia is a is to be i	ระว	
giosia, at t riiwast cor	er of the	୍ଟିଧ୍ୱରଷ୍ଟ୍ର ust of th	thence north e ka corner	easterly to of said Sect	t. 7 E.W.M., t a point on the ion 10; there	e south ! e northea	line of the

And, beginning at the S's corner of said Section 10; thence east to the southeast corner of the SW₃SE₄; thence N 0°19'24" E along the cast Time thereof 220.69 feet; thence N 88°08'51" K 125.18 feet; thence N 0°19'24" E 100 feet to the Green River; thence northerly and westerly along the Green River to the west line of the E's of Section 10; thence south to the Point of Beginning.

And, all that portion of the NMLNE's . 15; T. 21N., R. 7E.W.M. lying northersforty of a lipe drawn parallel to and 50 feet northwesterly of, as measured at right angles, the centerline of the C.M.St.P. and Pac. Railroad right of way.

. . (SEE, RÉVERSE SOF

CERTICICATE

Installation and maintenance of an access port as described in Ground. Water Bulletin No. 1 is required. An air line and gauge may be installed in addition to the access port.

The right to the use of the verter aforesaid hereby confirmed herestricies—the lands or place of use herein described, except as provided in RCW 9.00 3.880, 50 03.390, and 90.44,020.

This certificate of valer right is specifically stripect to refugue board for nonuse of water as provided in ECW 90.44-180.

Given nado my hand and the sed of this office at

Redword

Washington, this 13th ... day

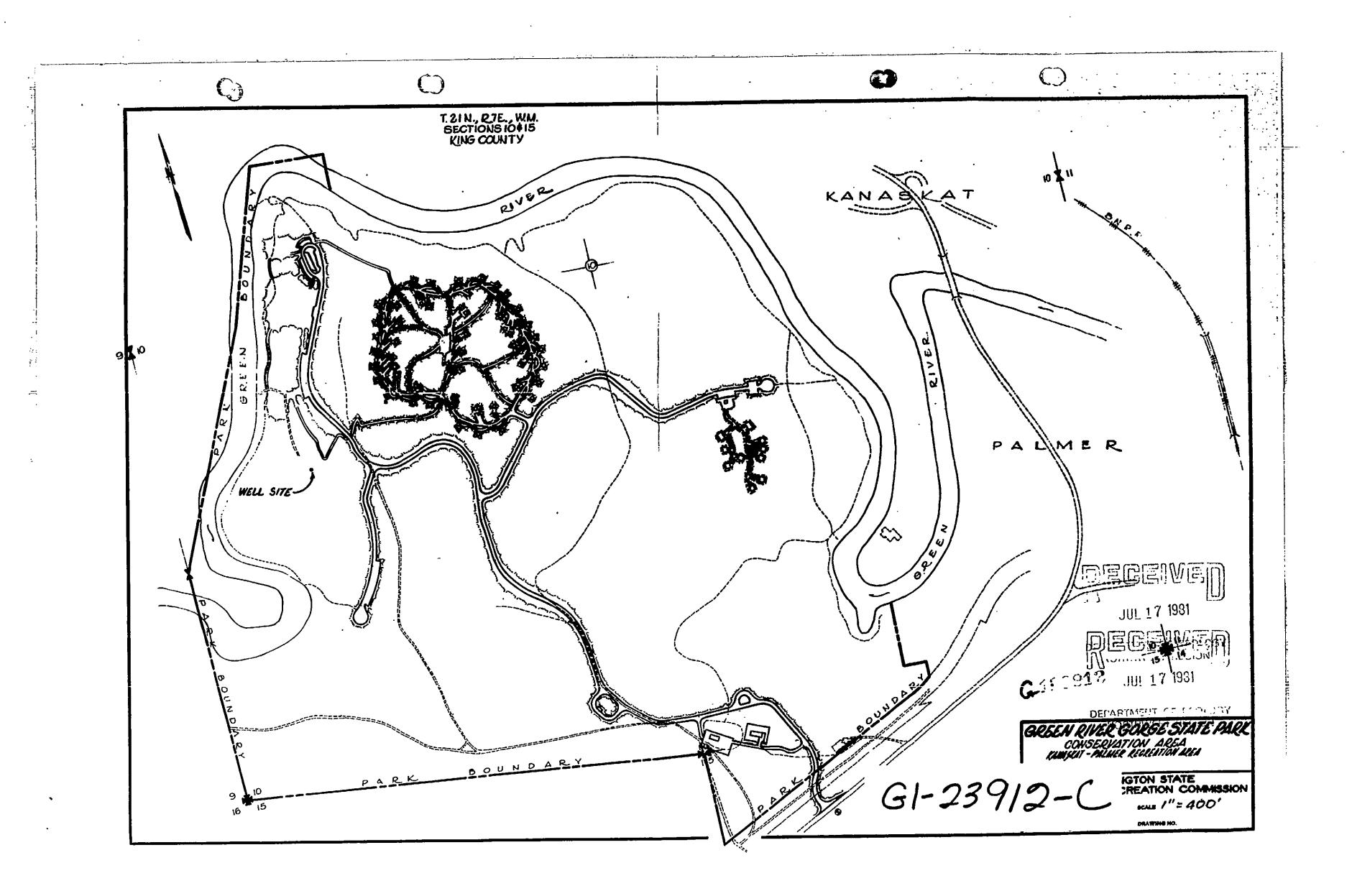
Deputingent of Peology

engine e peng data

ir.

ROPERT K. McCORMCK, Project May

FOR COUNTY USE ONLY



STATE OF WASHINGTON DEPARTMENT OF ECOLOGY

REPORT OF EXAMINATION TO APPROPRIATE PUBLIC WATERS OF THE STATE OF WASHINGTON

		eccordance with the protest thereto, and the rule				ATE NUMBER
IORITY DATE	APPLICATION	n number 2391 2	PERMITNUM	IBER	CEMINIC	ATE NUMBER
lovember 4, 1981	1. 01-	C291E				
ME			~~~			•
ASHINGTON STATE PARK	S AND RECR		SIUN	(STATE)		(ZIP CODE)
poress (STREET) 1150 Cleanwater Lane	(KY-11)	сти Olympia		Washingto	n	98504
						ŧ
		. •		-		- · .
•		•				
Y.N.: Y		PUBLIC WATERS	TO BE APPRO	PRIATED		
PURCE e11			•			•
RIBUTARY OF (IF SURFACE WATERS	· .				*	
				1 244 7 22 444	OC. CCCT PE	O VEAR
AXIMUM CUBIC FEET PER SECOND	1	AXIMUM GALLONS PEI	MINUTE	MAXIMUM AC		R YEAR
	<u></u>	IAXIMUM GALLONS PEI 100	MINUTE	MAXIMUM AC	7.0	
WANTITY, TYPE OF USE, PERIOD OF	F USE	100		MAXIMUM AC		R YEAR
UANTITY, TYPE OF USE, PERIOD OF Group domestic supply	Fuse and recre	100		MAXIMUM AC		R YEAR
UANTITY, TYPE OF USE, PERIOD OF Group domestic supply	Fuse and recre	100		MAXIMUM AC		RYEAR
UANTITY, TYPE OF USE, PERIOD OF Group domestic supply	Fuse and recre	100		MAXIMUM AC		RYEAR
UANTITY, TYPE OF USE, PERIOD OF Group domestic supply	Fuse and recre	100		MAXIMUM AC		R YEAR
UANTITY, TYPE OF USE, PERIOD OF Group domestic supply	F USE and recre	ation - conti	nuously			R YEAR
UANTITY. THE OF USE, PERIOD OF GROUP domestic supply ire protection - as	F USE and recre	ation - conti	nuously			R YEAR
UANTITY, TYPE OF USE, PERIOD OF DEPOY O	F USE and recre needed L(ation - continue of DIVE	nuously RSION/WITHD	RAWAL		R YEAR
UANTITY, TYPE OF USE, PERIOD OF DEPOY O	F USE and recre needed L(ation - continue of DIVE	nuously RSION/WITHD	RAWAL		R YEAR
UANTITY, TYPE OF USE, PERIOD OF DEPOY O	F USE and recre needed L(ation - continue of DIVE	nuously RSION/WITHD	RAWAL		R YEAR
UANTITY, TYPE OF USE, PERIOD OF DEPOY O	F USE and recre needed L(ation - continue of DIVE	nuously RSION/WITHD	RAWAL		r YEAR
DANTITY, TYPE OF USE, PERIOD OF CIPOUP domestic supply lire protection - as a protection - as a protection - as a protection - as a protection of the proximate location of the court of the court and 70 feet south and 70 feet sou	ruse and recreneeded L(IVERSION-WITO feet eas	ation - continue of DIVE	nuously RSION/WITHD	RAWAL		
ire protection - as a period of the protection - as a period of the protection of the proximate location of the proximate location of the period of the peri	ruse and recreneeded L(IVERSION-WITO feet eas	DCATION OF DIVE	ruously RSION/WITHD r of Sec.	RAWAL.	7.0	
DEATED WITHIN (SMALLEST LEGAL	ruse and recreneeded L(IVERSION-WITO feet eas	DCATION OF DIVE	RSION/WITHD of Sec. 1 township n. 21 LATTED PROP	RAWAL LO RANGE, (E. OR W.) W.M. 7 E	7.0 W.R.I.A. 9	COUNTY

Beginning at the southwest corner of Sec. 10, T. 21N., R. 7 E.W.M., thence north to the northwest corner of the SW4SW4; thence northeasterly to a point on the south line of the NW4 which is 600 feet east of the W4 corner of said Section 10; thence northeasterly to a point which is 450 feet south and 400 feet west of the northeast corner of the SW4NW4 of said Section 10; thence east 400 feet to the east line of the SW4NW4; thence south on said east line to the center of the Green River; thence easterly and southerly along the Green River to the east line of the NW4 of said Section 10; thence south to the S4 corner of Section 10; thence west along the south line of Section to the Point of Beginning.

And, beginning at the S_4 corner of said Section 10; thence east to the southeast corner of the SW_2SE_4 ; thence N 0°19'24" E along the east line thereof 220.69 feet; thence N 88°08'51" W 123.18 feet; thence N 0°19'24" E 160 feet to the Green River; thence northerly and westerly along the Green River to the west line of the E_2 of Section 10; thence south to the Point of Beginning.

And, all that portion of the NMANE'Sec. 15, T. 21N., R. 7E.W.M. lying northwesterly of a line drawn parallel to and 50 feet northwesterly of, as measured at right angles, the centerline of the C.M.St.P. and Pac. Railroad right of way.

DESCRIPTION OF PROPOSED WORKS

6" diameter well, 58 feet deep, screened at the bottom 10 feet in sand.

DEVELOPMENT SCHEDULE

BEGIN PROJECT BY THIS DATE: COMPLETE PROJECT BY THIS DATE: WATER PUT TO FULL USE BY THIS DATE:

Started 1 yr from permit issuance 2 yrs from permit issuance

REPORT

Background:

This application to withdraw 100 gallons per minute from a well at Green River Gorge State Park near Black Diamond for the purpose of group domestic supply, recreation, and fire protection was received on November 4, 1981 from Washington State Parks and Recreation Commission.

Public notice of this application was made in The Enumclaw Herald on November 12 and 19, 1981 and no protests or objections were filed.

Investigations:

Information pertinent to this application was office investigated March 18, 1982. This application was originally filed on July 17, 1981 for withdrawal at a rate of 35 gpm. The applicant requested an increase in the amount of water and the addition of fire protection in a letter received November 4, 1981. The request was a priority date of the application was changed to November 4, 1981 accordingly.

The subject well is intended to supply 2 residences, 60 campsites and associated shops and outbuildings. The well is located approximately 300 feet from the Green River and 40 feet higher in elevation. The well is 6 inches in diameter, 58 feet deep and screened at the bottom 10 feet in sand. Aquifer testing shows the well has a specific pumping capacity of about 52 gpm and so is easily capable of producing the applied-for 100 gpm.

Due to the distance of the well from the Green River, it is not considered to be in significant hydraulic continuity with the river. The lack of other wells in the SW4 of Section 10 indicates that existing rights will not be adversely affected by granting this appropriation.

The annual requirement for two year-round domestic supplies is 2.0 acre-feet per year and for 60 campsites is an additional 5.0 acre-feet based on a consumption rate of 300 gpd per campsite for a season of 90 days per year.

Conclusion:

In accordance with Section 90.03 and 90.44 RCW, I find that there is water available for appropriation from the source in question and that the appropriation as recommended above will not impair existing rights or be detrimental to the public welfare. Therefore, permit should issue subject to existing rights and indicated provisions.

Recommendation:

I recommend that this application to withdraw 100 gallons per minute from a well near black Diamond be granted and permit issue with an annual quantity of 7.0 acre-feet per year.

Installation and maintenance of an access port as described in Ground Water Bulletin, No. 1 is required. An air line and gauge may be installed in addition to the access port.

REPORT BY

David P. Carlow DATE:

5/26

STATE OF WASHINGTON DEPARTMENT OF ECOLOGY

REPORT OF EXAMINATION TO APPROPRIATE PUBLIC WATERS OF THE STATE OF WASHINGTON

Surface	Water (Issued in ac	cordence with the pr thereto, and the rule	ovisions of Chapter 1 Is and regulations of (17, Laws of Washing the Department of 6	pton for 1917, and	
X Ground	Water (Issued in acc					
PRIORITY DATE // ///	APPLICATION	NUMBER	PERMIT NUMBER		CERTIFICATE N	*****
-July 17, 1981	G1-239				CERTIFICATER	week
						
Washington State P	arks & Recrea	tion Commiss:	ion			
ADDRESS (STREET)		(CITY)		(STATE)		(ZIP CODE)
7150 Cleanwater La	ne (KY-11)	Olymp	oia .	Washingto	n98	504
•				• •	· · - · - · ·	-·- <u>-</u> -
SOURCE	. Р	UBLIC WATERS T	O BE APPROPRIAT	TED .		
Well					•	
TRIBUTARY OF LIF SURFACE WATER	RS)		•			
MAXIMUM CUBIC FEET PER SECON		MUM GALLONS PER	WINUTE (PP PER 121)	MAXIMUM AC	RE-FEET PER YEAR	
Group domestic supp	of use oly — recreati	onal supply	- continuous	ly	7.0	
Fire protect:	m - as	needed				•
	1000	71011 07 711 777			·	
APPROXIMATE LOCATION OF	LUCA		ION/WITHDRAWA			
800 feet	South	and -	100 feet	t east	of a	14
corner	of sec	. 10		•		
LOCATED WITHIN ISMALLEST LEGA	L SUBDIVISION)			E. 'E. OR W.: W.M.	W.R.I.A. COUNTY	
NW 1/4 SW 1/4		10	21	7E	9 King	<u> </u>
от	la aci		TTED PROPERTY			
	BLOCK	.	F (GIVE NAME OF	PLAT OR ADDITIO)N)	
Li	GAL DESCRIPTIO	N OF PROPERTY	ONWHICHWAT	ER IS TO BE HE	50	

Beginning at the southwest corner of Section 10, Township 21 North, Rnage 7 East, W.M., thence north to the northwest corner of the SW4 SW4; thence northeasterly to a point on the south line of the NW4 which is 600 feet east of the west 4 corner of said Section 10; thence northeasterly to a point which is 450 feet south and 400 feet west of the northeast corner of the SW4 NW4 of said Section 10; thence east 400 feet to the east line of the SW4 NW4; thence south on said east line to the center of the Green River; thence easterly and southerly along the Green River to the east line of the NW4 of said Section 10; thence south to the south 4 corner of Section 10; thence west along the south line of Section to the Point of Beginning.

And, beginning at the S½ corner of said Section 10; thence east to the southeast corner of the S¼ SE½; thence N 0°19'24" E along the east line thereof 220.69 feet; thence N 88°08'51" W 123.18 feet; thence N 0°19'24" E 160 feet to the Green River; thence northerly and westerly along the Green River to the west line of the E½ of Section 10; thence south to the Point of Beginning.

And, All that portion of the NWA NE% Section 15, Township 21 North, Range 7 East, W.M. lying northwesterly of a line drawn parallel to and 50 feet northwesterly of, as measured at right angles, the centerline of the C.M. St.P. and Pac. Railroad right of way.

REPORT OF EXAMINATION

ECY 040-1-26 (Rev. 4-77)

DESCRIPTION OF PROPESED WORKS 6" diameter well, so feet deep, excelled at bottom 10" feet in sand DEVELOPMENT SCHEDULE BEGIN PROJECT BY THIS DATE: WATER PUT TO FULL USE BY THIS DATE: STANCED DESCRIPTION OF PROPESED WORKS WATER PUT TO FULL USE BY THIS DATE: WATER PUT TO FULL USE BY THIS DATE:

PROVISIONS

STATE OF WASHINGTON DEPARTMENT OF ECOLOGY

CERTIFICATE OF WATER RIGHT

CERTIFICATE NUMBER	PERMIT NUM	BER	APPLICATION NUMBER		PRIORITY DATE		
S1-00506C	155	56	20899		April	1 15, 1968	
NAME							
TOWN OF BLACK	DIAMOND						
ADDRESS (STREET)		(CITY)		(STATE)		(ZIP CODE)	
	v that the herein nam	Black Di		Washingto		98010	
use of said water	rovisions contained in irs has been perfected epartment of Ecology	in accordance with	the laws of the S ord as shown.				
SOURCE		TOBLIC WATER TO E	LAFFROFRIATED				
Three (3) unn	amed springs						
Green River							
MAXIMUM CUBIC FEET	PER SECOND	MAXIMUM GALLONS PER	MINUTE	MAXIMUM ACI	RE-FEET PER YEA	R	
3:0							
3.0	SE PERIOD OF USE				351.0		
QUANTITY, TYPE OF US					351.0		
QUANTITY, TYPE OF US	se, PERIOD OF USE	use			351.0		
QUANTITY, TYPE OF US		use			351.0		
QUANTITY, TYPE OF US		use			351.0		
QUANTITY, TYPE OF US		use			351.0		
QUANTITY, TYPE OF US		use			351.0		
QUANTITY, TYPE OF US	ply - continuous	LOCATION OF DIVI	ERSION/WITHDRAWA		351.0		
QUANTITY, TYPE OF US Municipal Sup	ON OF DIVERSION/WITHDRA	LOCATION OF DIVI					
QUANTITY, TYPE OF US Municipal Sup	ply - continuous	LOCATION OF DIVI	ERSION/WITHDRAWA			orth	
APPROXIMATE LOCATIO	on of Diversion/Withdra	LOCATION OF DIVI	#2 - 200 feet v	L mest and 8	300 feet n		
APPROXIMATE LOCATIO	ON OF DIVERSION/WITHDRA	LOCATION OF DIVI	#2 - 200 feet v	L mest and 8	300 feet n		
QUANTITY, TYPE OF US Municipal Sup APPROXIMATE LOCATIO	on of Diversion/Withdra	LOCATION OF DIVI	#2 - 200 feet v	L mest and 8	300 feet n	n 19	
APPROXIMATE LOCATION #1 = 325 feet #3 = 425 feet	on of Diversion/Withdra's east and 1250 for west and 600 fee	LOCATION OF DIVI	#2 - 200 feet w	L mest and 8	of Section	n 19	
APPROXIMATE LOCATIO	on of Diversion/Withdra's east and 1250 for west and 600 fee	LOCATION OF DIVI	#2 - 200 feet wom south quarter TOWNSHIP N. RANGE, (est and s	of Section	n 19	
APPROXIMATE LOCATION #1 = 325 feet #3 = 425 feet	on of Diversion/Withdra's east and 1250 for west and 600 fee	LOCATION OF DIVI	#2 - 200 feet w	est and a	of Section	n 19	
APPROXIMATE LOCATIO 11 = 325 feet 13 = 425 feet LOCATED WITHIN (SMA	on of Diversion/Withdra's east and 1250 for west and 600 fee	LOCATION OF DIVI	#2 - 200 feet wom south quarter TOWNSHIP N. RANGE, (est and a	of Section	n 19	

Area served by the Town of Black Diamond.

Diversion intake shall be tightly screened at all times with wire mesh having openings with dimensions not greater than 0.125 (1/8) inch.

Nothing in this certificate shall be construed as excusing the certificate holder from compliance with any applicable federal, state, or local statutes, ordinances, or regulations including those administered by local agencies under the Shoreline Management Act of 1971.

The right to the use of the water aforesaid hereby confirmed is restricted to the lands or place of use herein described, except as provided in RCW 90.03.380, 90.03.390, and 90.44.020.

This certificate of water right is specifically subject to relinquishment for nonuse of water as provided in RCW 90.14.180.

> JOHN A. BIGGS, Director Department of Ecology

ENGINEERING DATA

OK Hut

R. JERRY BOLLEN, Assistant Director

FOR COUNTY USE ONLY

REPORT OF EXAMINATION

Date of application April	15, 1968 Da	te of examinat	ion Novembe	r 21, 1968	Applicati	on No	20899
Name Town of Black D							
Quantity applied for 8.0	c.f.s. Use.	municipa	1 supply				
Source of appropriation 3	unnamed springs			Tributary of	Green l	River	***************************************
ESEESW and Legal sub. NW SW SE	Sec. 19	Twp	21 N.	Rge. 7 E.	County	King	
Measured or estimated quar	ntity 12 c.f.	1.		Probable low	flow	6 c.f.s.	
Quantity previously approp	riated: W.T. 2.5	3 c.f.s.	CWT	0	E.T	2.93 c.1	
Other use made of water	power						
Diversion works contemplated to contemplate to cont	iversion box ad	ijacent to t	oncrete col he concrete	lection tank dam. Gravi	at spr ty pipe	ing #3, g line from	ravity the
Irrigable acreage: Planned		Present.		Fea	asible		
Other water rights appurten	ant to this land.	laim of vest	ed rights t	hrough use o	f water	prior to	June 6, 1917.
Progress of project to re	novate existing	system and	completely	box in the	eprings	(project	started)
Protests none							
Quantity recommended (tot	al) 8.0 c.f.s.,	t per Juig		per year	I	Oom	
Power	Municipal	8.0 c.f.s.,	551 acre-f	eet/ Other us	es		
Department of Fisheries and							

Special remarks and provisions:

In accordance with the recommendations of the Department of Fisheries and Game, the permit shall be issued subject to the following provisions: Diversion intake shall be tightly screened at all times with wire mesh having openings with dimensions not greater than .125 inch.

It is noted that the construction of the facilities for the appropriation of water under this application will require removal of material from or adjacent to a stream channel or water-course. Applicant is therefore advised that a Hydraulic Approval should be obtained from the Departments of Fisheries and Game prior to commencing work (Fisheries Code 75.20.100).

Use of the waters to be appropriated under this application will be for a public water supply. State Board of Health rules require every owner of a public water supply to obtain written approval from the State Director of Health prior to any new construction or alterations of a public water supply. The applicant is advised to contact the Washington State Department of Health, 304 Public Health Building, Olympia, with regard to the need for compliance.

The water requirement for this area is based on a per capita demand of 120 gallons per day, or 551 acre-feet annually for the projected area population of 4100 as of 1985.

Applicant claims vested rights for a portion of said waters by virtue of continued use prior to 1917. Therefore, permit will issue as follows: "The total annual diversion shall not exceed 551 acre-feet less any amount diverted under existing rights."

Applicants have Surface Water Certificate #3580 on the same source, said certificate issued for 2.93 cubic foot per second for power. This power was developed and used to operate pumps to transport water to the Town of Black Diamond. This power use will be abandoned in favor of commercial power.

As provided under RCW 43.21.130 and 90.03.360, a master meter shall be installed in this system to measure the total amount of the diversion.

In accordance with Section 90.03.290 RCW, I find that there is water available for appropriation from the source in question and that the diversion proposed in the application will not impair existing rights or be detrimental to the public welfare. Therefore, permit should issue as recommended above, subject to existing rights and indicated provisions.

Signed at Olympia, Washington this 24 day of January, 1969

DEAN WOOD

Water Resources Inspector Division of Water Management

Dean Ford

CERTIFICATE	RECORD	No. — 3—	PAGE	No. 1282
CHILITITICALLE	TITLOTIT	1101	T 4 T F F F F F F F F F F F F F F F F F	TI C.I

STATE OF WASHINGTON, COUNTY OF

King-

CERTIFICATE OF WATER RIGHT

(For rights perfected under original, enlargement or secondary permits.)

(In accordance with the provisions of Chapter 117, Laws of Washington for 1917, and the regulations of the State Supervisor of Hydraulics thereunder.)

			reka Navy Coal Company		
-			, State of		
			ate Supervisor of Hydraulics of		
			, a tributary o		
for the p	nurposes of	Mini	ng (coal washing)		
that said	right to the	e use of said w	mit No-2875— issued by the aters has been perfected in accordate Supervisor of Hydraulics of	ordance with the law:	s of Washingto
Volume	, a	t Page 1282	on the 19th-day of	December	, 19 39; the
which su actually per	ch right is beneficially second.	entitled and he used for said	rom June 22, 1939 ereby confirmed, for the purpose purposes, and shall not exceed ader such right to which the w	ses aforesaid, is limited -0.2 of a cubi	ed to an amou
			put to beneficial use, is as followed		
	PLACE OF 1	USE		FOR IRRIC	GATION
Section	Township	Range	LEGAL SUBDIVISION	No. Acres Described in Permit	No. Acres Actually Irrigated
				FOR PO	MATER
	Township	Range	LEGAL SUBDIVISION	H. P. Described in Permit	H. P. Actually Developed
Section	Township	Range		Tellint	Developed
			4140 2002	To Jackie	
Section	Township	Range	LEGAL SUBDIVISION	FOR OTHE	ER USES
-21-	21 N.	- 7 E.W.M-	— $SW_{4}^{\frac{1}{4}}$ of $SE_{4}^{\frac{1}{4}}$	— Coal was	shing
use here	in describe	d, except as p	eater aforesaid hereby confirme rovided in Section 39, Chapter ture of the State Supervisor of	117, Session Laws 191	7.

State Supervisor of Hydraulics.

Certificate of Water Right

Recorded in the office of State Supervisor
of Hydraulics, Olympia, Washington, in
Book No 3of Water Right
Certificates, on Page=1282, on
the 19th-day of December,
19.39
STATE OF WASHINGTON, County of King }ss. I certify that the within was received and duly recorded by me in Volume of Book of Water Right Certificates, Page on the day of, 19
, 13

STATE PRINTING PLANT

PROGRESS SHEET

Name: Eureka Navy Coal Co., Assigned to: Cumberland Date:

APPLI. NO. 4884

PERMIT NO. ~070

CERT. NO. 1282

Appli. received 6-22-39 Initial Exam. fee received 6-22-39 Appli. returned for completion or correction Received Statement of add. exam. fee sent Amount Additional examination fee received
Application amendedApplication cancelled
O.K'd for publication by 76Cu. Date 1,1939, Ontice of Water Right Application sent 7-6-39 Protests filed Affidavit of Publication received and checked 8-8-39
Temporary Permit issuedto
Examination made 10-31-39 by RTF Protest Game, 8-11-39; ON Stame, provision, 11-8-39 O.K.'d for Permit 11-17-39 by RTF
Statement of filing and recording fee sent 11-20-39 Amount \$10.00 Filing and recording fee received 11-30-39 No. 2070
Notice of Beginning of Construction sent 11-30-39 Time for " " extended to Fee Fee Filed 12-9-39
Notice of Completion sent 12-9-39 Time for " of Construction extended to filed " " filed
Notice of Complete Application of Water sent 12-9-39 Time for " " extended to 12-15-39 Notice of " " filed 12-15-39
Proof of Appropriation sent 12-9-39; filed 12-15-39
Statement of fee for final certificate sent 12-9-39 Amount \$1.40 Fee received 12-15-39 Final Certificate of Water Right Issued 12-19-39 No. 1282

Sec. 2/ Twp. 21 N. R. 7 E. W.M.



Be sure to show distance and bearing of point of diversion from nearest 40-acre corner. Also traveling directions from nearest town on main highway

Cumberland

4884

CERTIFICATE RECORD No. 6 , PAGE No. 2518

STATE OF WASHINGTON, COUNTY OF King

CERTIFICATE OF WATER RIGHT

(In accordance with the provisions of Chapter 117, Laws of Washington for 1917, and amendments thereto, and the rules

Washington Washington, of a rig Green River Sees of State Supervisor of dance with the laws Washington and ente ine :; that the am es aforesaid, is limite ter hereby confirmed es:	Hydraulics, and s of Washington, ered of record in, 19 46; that nount of water to ed to an amount d is appurtenant,
Washington, of a rig Green River ses of State Supervisor of dance with the laws Washington and ente ine ; that the am es aforesaid, is limite ter hereby confirmed	Hydraulics, and s of Washington, ered of record in, 19 46; that nount of water to ed to an amount d is appurtenant,
Green River ses of State Supervisor of dance with the laws Washington and enterine ; that the ames aforesaid, is limited the confirmed terms of the confirmed	Hydraulics, and s of Washington, ered of record in, 19 46 ; that nount of water to ed to an amount d is appurtenant,
State Supervisor of dance with the laws Washington and enterine ; that the ames aforesaid, is limited the confirmed ter hereby confirmed	Hydraulics, and s of Washington, ered of record in, 19 46 ; that nount of water to ed to an amount d is appurtenant,
State Supervisor of dance with the laws Washington and enterine ; that the ames aforesaid, is limited the confirmed ter hereby confirmed	Hydraulics, and s of Washington, ered of record in, 19.46.; that nount of water to ed to an amount d is appurtenant,
State Supervisor of dance with the laws Washington and enterine ; that the ames aforesaid, is limited at a confirmed ter hereby confirmed	Hydraulics, and s of Washington, ered of record in, 19 46; that nount of water to ed to an amount d is appurtenant,
dance with the laws Washington and enterine ; that the am es aforesaid, is limited ad. ter hereby confirmed	s of Washington, ered of record in, 19 46; that nount of water to ed to an amount d is appurtenant,
dance with the laws Washington and enterine ; that the am es aforesaid, is limited ad. ter hereby confirmed	s of Washington, ered of record in, 19 46; that nount of water to ed to an amount d is appurtenant,
ter hereby confirmed	nount of water to ed to an amount d is appurtenant,
ter hereby confirmed	nount of water to ed to an amount d is appurtenant,
es aforesaid, is limited.	d is appurtenant,
nd . ter hereby confirmed	d is appurtenant,
er hereby confirmed	d is appurtenant,
ter hereby confirmed	d is appurtenant,
	GATION
FOR IRRIC	
No. Acres Described in Permit	No. Acres Actually Irrigated
No. 1018; thence ship the state of the state	thence North ence South feet North 4053' West of road; the
FOR PO	
H. P. Described in Permit	H. P. Actually Developed
FOR OTHE	ER USES
	ppry cwo
houses	
	29.
	houses tis restricted to the apter 122, Laws of 193 Hydraulics affixed th

Certificate of Water Right

Recorded in the office of State Supervisor
of Hydraulics, Olympia, Washington, in
Book No. 6 of Water Right
Certificates, on Page 2518, on
the 29th day of June,
19.46
STATE OF WASHINGTON, County of
County of
I certify that the within was received
and duly recorded by me in Volume
of Book of Water Right Certificates, Page
on the day of
, 19

STATE PRINTING PLANT, OLYMPIA, WASHINGTON

STATE OF WASHINGTON, COUNTY OF King

CERTIFICATE OF WATER RIGHT

(In accordance with the provisions of Chapter 117, Laws of Washington for 1917, and amendments thereto, and the rules and regulations of the State Supervisor of Hydraulics thereunder.)

		KH:	GH H. BENTON, JR., & NNETT & DELLA TRETHEW	VE:Y	
			State of		
			tate Supervisor of Hydraulics		
			ngs and /stream, a tributary		
with point	or points o	f diversion	within the $NE\frac{1}{4}$ of $SW_4^{\frac{1}{4}}$	-	
Sec. 17	, Twp. 2	l N., Ran	ge. 7 E., W. M., for the p	urposes of	
		domesti	c supply for resort a	and trout pools	
under Ap	propriat	ion Pe	rmit No. 5087 issued by	the State Supervisor of	Hydraulics, and
			waters has been perfected in a State Supervisor of Hydraulics		
Volume	7 , at	Page 326	0 , on the 8th day of	April	, 1949.; that
the right h	nereby confi	irmed dates	from August 23, 1946	; that the an	nount of water to
which suc	h right is e	ntitled and	hereby confirmed, for the pu	irposes aforesaid, is limit	ted to an amount
			d purposes, and shall not exce		
Ü			a cubic foot per seco		
A des	scription of	the lands 1	under such right to which the	e water hereby confirme	d is appurtenant,
			is put to beneficial use, is as f		
	PLACE OF US	E		FOR IRRI	
Section	Township	Range	LEGAL SUBDIVISION	No. Acres Described in Permit	No. Acres Actually Irrigated
25 173	Emmo-		, ,		
					*
LOCA	TION OF POWE	R PLANT	LEGAL SUBDIVISION	H. P. Described in	H. P. Actually
Section	Township	Range		Permit	Developed
	Township	Range	LEGAL SUBDIVISION	FOR OTH	ER USES
Section			land described belo	ow domestic su	pply for
Section					
Section				resort and	trout pools
			A ratification of the	resort and	
The 1			water aforesaid hereby confir	rmed is restricted to the	lands or place o
The r	n described	, except as	provided in Sections 6 and 7,	rmed is restricted to the , Chapter 122, Laws of 19	lands or place o
The r	n described	, except as		rmed is restricted to the , Chapter 122, Laws of 19	lands or place o
The ruse herein	n described	, except as	provided in Sections 6 and 7, nature of the State Superviso	rmed is restricted to the , Chapter 122, Laws of 19	lands or place o

che of the of war of said south four leader of the long suid the of the

and orders, more or less;

and the deriver agrees, more or less;

and the deriver agrees, more or less;

and follows and part at the Sad of Sec. Mr. The. Dist. The of the offer and the offer the second follows. The parameter of the Sec. The second follows at the Sec. The S

to the right of the project that the was of the old road alone.

play to enth stack adv no only a te intagrad only :

isabagrug tawate

ENGINEERING DATA town

Certificate of Water Right

Recorded in the office of State Supervisor of Hydraulics, Olympia, Washington, in Book No. 7 of Water Right Certificates, on Page 3260 on the 8th day of April 19_49

STATE OF WASHINGTON,
County of I certify that the within was received and duly recorded by me in Volume of Book of Water Right Certificates, Page on the On the day of May of May of Mater Right Certificates, Page On the On the May of May of Mater Right Certificates, Page On the May of May of Mater Right Certificates, Page On the May of May of Mater Right Certificates, Page May of Mater Right May of Mater Right May of Mater Right May of Mater R

Parcel A: That part of the SW4 of Sec. 17, Twp. 21 N., Rge. 7 E.W.M., lescribed as follows: Beginning at a point on the brow of the bluff overlooking Green River, which is 1296.23 feet North and 984.56 feet East of the Southwest corner of said Sec. 17, and running thence North 51°13' 10" East 145.5 feet, more or less, to a point on the Northerly line of the 60 foot right of way of road #1018, commonly known as the "Franklin-Howard Connection Road": thence following said right of way line in a Howard Connection Road"; thence following said right of way line in a Southerly direction on a curve to the left having a radius of 163.25 feet a distance of 140.8 feet; thence South 12°17' East 229.49 feet; thence on a curve to the right having a radius of 113.24 feet a distance of 133.6 feet; thence South 54°46' West 33.26 feet to a point on the brow of the bluff overlooking Green River, being a point on said Northerly right of way line opposite County Engineer's Station #386 plus 67, same being the Northeasterly end of the steel span of Bridge #1018-A; thence following along said brow of bluff in a Northerly direction 450 feet, more or less, to the point of beginning, containing 0.973 of an acre, more or less; Parcel B: Also beginning at a point on the Southerly line of the right of way of said County road opposite County Engineer's Station 386 plus the same being the Northeasterly end of the steel span of Bridge #1018-A, said point of beginning being 837.12 feet North and 1089.74 feet East of the Southwest corner of said Sec. 17, Twp. 21 N., Rge. 7 E.W.M., and running thence North 83°41' East 280 feet, more or less, to a point in the Westerly line of the right of way of said county road; thence following said line of right of way in a Northerly direction on curve to the right having a radius of 313.27 feet, a distance of 45 feet, more or less, to a point of reverse curve; thence on a curve to the left having a radius of 328.17 feet, a distance of 171.83 feet; thence North 12°17' West 230.43 feet; thence on a curve to the left having a radius of 103.25 feet a distance of 324.4 feet; thence South 12°17' East 229.49 feet; thence on a curve to the right having a radius of 173.24 feet a distance of 204.40 feet; thence South 54°46' West 33.26 feet to the point of beginning, containing 2.491 acres, more or less; Also that part of the SW4 of Sec. 17, Twp. 21 N., Rge. 7 E.W. M., described as follows: Beginning at a point on the brow of the bluff overlooking Green River, which is 1296.23 feet North and 984.56 feet East of the Southwest corner of Sec. 17, said point being identical with the point of beginning of parcel heretofore deeded to Bessie W. Craine, and running thence along said brow of bluff in a Southerly direction 500 feet, more or less, to a point on the Southerly line of the right of way of County Road No. 1018 opposite Engineer's Station 386 plus 67, said point being 837.12 feet North and 1089.74 feet East of the Southwest corner of said Sec. 17; thence North 83°41' East 280.00 feet to the West line of the right of way of said county road; thence Southerly along said line of right of way on a curve to the left having a radius of 313.27 feet a distance of 97.2 feet; thence South 8°50' East 379.27 feet; thence on a curve to the right having a radius of 328.17 feet a distance of 24.5 feet; thence North 75°30' West 350 feet; more or less, to the East bank of Green River; thence following up the said East bank 900 feet, more or less; to a point South 51°13'40" West of the point of beginning; thence North 51°13'40" East 100 feet, more or less, to the point of beginning, save and except the 60 foot right of way of said County Road #1018, containing 4.00 cares. taining 4.00 acres, more or less; rarcel D: That part of the SW of Sec. 17, Twp. 21 N., Rge. 7 E.W.M., described as follows: Beginning at a point on the East line of the right of way of the Franklin-Howard Road #1018, said point being 363.60 feet
North and 1496.13 feet East of the Southwest corner of said Sec. 17, and
running thence North 87°39'03" East 255.41 feet to the center line of old road; thence North 21°30' West 210.79 feet along said center line of old road; thence North 00°41' West 270.00 feet, more or less, along said center line of old road to the South line of the right of way of the F. Nolte Road No. 194; thence Northwesterly along the said line of right of way 375.0 feet, more or less, to the East line of the right of way of said Franklin-Howard Road #1018; thence Southerly along said line of right of way 800 feet, more or less, to the point of beginning, subject, however, to the right of the public to the use of the old road aforesaid for highway purposes; Parcel E: Also beginning at a point on the North line of said Road #194 at a point 1278.22 feet North and 1403.47 feet East of the said

Parcel A: That part of the SW of Sec. 17, Twp. 21 N., Rge. 7 E.W.M., lescribed as follows: Beginning at a point on the brow of the bluff overlooking Green River, which is 1296.23 feet North and 984.56 feet East of the Southwest corner of said Sec. 17, and running thence North 51°13' 10" East 145.5 feet, more or less, to a point on the Northerly line of the 60 foot right of way of road #1018, commonly known as the "Franklin-Howard Connection Road"; thence following said right of way line in a Southerly direction on a curve to the left having a radius of 163.25 feet a distance of 140.8 feet; thence South 12°17' East 229.49 feet; thence on a curve to the right having a radius of 113.24 feet a distance of 133.6 feet; thence South 54°46' West 33.26 feet to a point on the brow of the bluff overlooking Green River, being a point on said Northerly right of way line opposite County Engineer's Station #386 plus 67, same being the Northeasterly end of the steel span of Bridge #1018-A; thence following along said brow of bluff in a Northerly direction 450 feet, more or less, to the point of beginning, containing 0.973 of an acre, more or less; Parcel B: Also beginning at a point on the Southerly line of the right of way of said County road opposite County Engineer's Station 386 plus 67, the same being the Northeasterly end of the steel span of Bridge #1018-A, said point of beginning being 837.12 feet North and 1089.74 feet East of the Southwest corner of said Sec. 17, Twp. 21 N., Rge. 7 E.W.M., and running thence North 83°41' East 280 feet, more or less, to a point in the Westerly line of the right of way of said county road; thence following said line of right of way in a Northerly direction on curve to the right having a radius of 313.27 feet, a distance of 45 feet, more or less, to a point of reverse curve; thence on a curve to the left having a radius of 328.17 feet, a distance of 171.83 feet; thence North 12°17' West 230.43 feet; thence on a curve to the left having a radius of 103.25 feet a distance of 324.4 feet; thence South 12°17' East 229.49 feet; thence on a curve to the right having a radius of 173.24 feet a distance of 204.40 feet; thence South 54°46' West 33.26 feet to the point of beginning, containing 2.491 acres, more or less; Parcel C: Also that part of the SW4 of Sec. 17, Twp. 21 N., Rge. 7 E.W. M., described as follows: Beginning at a point on the brow of the bluff overlooking Green River, which is 1296.23 feet North and 984.56 feet
East of the Southwest corner of Sec. 17, said point being identical with the point of beginning of parcel heretofore deeded to Bessie W. Craine, and running thence along said brow of bluff in a Southerly direction 500 feet, more or less, to a point on the Southerly line of the right of way of County Road No. 1018 opposite Engineer's Station 386 plus 67, said point being 837.12 feet North and 1089.74 feet East of the Southwest corner of said Sec. 17; thence North 83°41' East 280.00 feet to the West line of the right of way of said county road; thence Southerly along said line of right of way on a curve to the left having a radius of 313.27 feet a distance of 97.2 feet; thence South 8°50' East 379.27 feet; thence on a curve to the right having a radius of 328.17 feet a distance of 24.5 feet; thence North 75°30' West 350 feet; more or less, to the East bank of Green River; thence following up the said East bank 900 feet, more or less; to a point South 51°13'40" West of the point of beginning; thence North 51°13'40" East 100 feet, more or less, to the point of beginning, save and except the 60 foot right of way of said County Road #1018, containing 4.00 acres, more or less; Parcel D: That part of the SW of Sec. 17, Twp. 21 N., Rge. 7 E.W.M., described as follows: Beginning at a point on the East line of the right of way of the Franklin-Howard Road #1018, said point being 363.60 feet North and 1496.13 feet East of the Southwest corner of said Sec. 17, and running thence North 87°39'03" East 255.41 feet to the center line of old road; thence North 21°30' West 210.79 feet along said center line of old road; thence North 00°41' West 270.00 feet, more or less, along said center line of old road to the South line of the right of way of the F. Nolte Road No. 194; thence Northwesterly along the said line of right of way 375.0 feet, more or less, to the East line of the right of way of said Franklin-Howard Road #1018; thence Southerly along said line of right of way 800 feet, more or less, to the point of beginning, subject, however, to the right of the public to the use of the old road aforesaid for highway purposes; Parcel E: Also beginning at a point on the North line of said Road #194 at a point 1278.22 feet North and 1403.47 feet East of the said Southwest corner of Sec. 17, and running thence East 21.78 feet; thence North 04°12' West 226.41 feet; thence West 64.17 feet; thence South 04°12' East 112.48 feet to the North line of said Road #1018; thence Southeasterly along the Northerly line of said roads, 130.0 feet, more or

less, to the point of beginning.

Certificate of Water Right

Recorded in the office of State Supervisor
of Hydraulics, Olympia, Washington, in
Book No. 7 of Water Right
Certificates, on Page 3260 , on
the 8th day of April ,
1949
State of Washington, County of
and duly recorded by me in Volume

STATE PRINTING PLANT, OLYMPIA, WASHINGTON

of Book of Water Right Certificates, Page

day of

REPORT OF EXAMINATION
May 1, 1946 / May 1, 1946 / Application No. 7401
Name Hugh H. Benton, Jr. et al Address 1222 Second Ave., Seattle
Quantity Applied for 3.00 c.f.s. Use domestic, resort purpose & trout pools
Source of Approp. unnamed springs &/Trib. of Green River
Legal Sub. NE of SW Sec. 17 Twp. 21 N Rge. 7 E County King
Measured or Estimated quantity below Probable low flow
Quantity previously approp. 02 Consumptive quantity approp. 02
Other use made of water
Diversion works contemplated or observed 2" gravity pipeline at spring
source and point of diversion. No storage.
Other Equipment
Irrigable Acreage: Planned Present Feasible
Soil & Topography Type of Crops
Progress of Project

Special Remarks and Provisions:

The main spring was flowing approximately .50 c.f.s. This is the location of the intake for the existing water systems including Mr. Elder's who holds the only prior right.

Quantity Recommended (Total) 20 Irrig. Resort Domestic 10

Power Municipal Other Uses 10 Trout Pools

It is believed that November will be close to the low flow month for these springs due to lag after the precipitation period. The springs were again observed on May 1, and the flow was roughly three times what it was in November of last year.

Two other subsequent filings have been received on this same source of water, but since there is ample for all as far as domestic water is concerned none will be denied. As all the overflow from this spring and others is flowing through the trout pools in question only a nominal amount should be set aside for this purpose.

Signed this 8th day of May, 1947.

M. G. Walker, Engineer Division of Hydraulics

STATE OF WASHINGTON, COUNTY OF King

CERTIFICATE OF WATER RIGHT

(In accordance with the provisions of Chapter 117, Laws of Washington for 1917, and amendments thereto, and the rules

	Enu	mclaw	, State of	Washington	has made
proof to th			ate Supervisor of Hydraulics of		
			pring , a tributary of		
			vithin the NE4 of SW4		
_			e. 7 E., W. M., for the purpos		
			domestic supply		
that said rand is here Volume The right has which such actually be	ight to the eby confirm 7 at the ereby confirm the right is eneficially to	use of said water by the St Page 3090 irmed dates for titled and haused for said 0.00	mit No. 5271 issued by the saters has been perfected in accordate Supervisor of Hydraulics of No. 5, on the 30th day of Trom June 5, 1947 dereby confirmed, for the purpose purposes, and shall not exceed the same of the purpose of a cubic foot per same of the	dance with the law Washington and ent fuly ; that the ares aforesaid, is limited	ered of record in 19.48; that nount of water to ted to an amoun
			nder such right to which the wat put to beneficial use, is as follou		a is appurtenum
	PLACE OF US	Е		FOR IRRIGATION	
Section	Township	Range	LEGAL SUBDIVISION	No. Acres Described in Permit	No. Acres Actually Irrigated
21 N., I line of 233.71 1 Vest 272	Rge. 7 E the Fra feet Eas 2.36 fee	.W.M. des nklin-How t of the t; thence	of SW1 of Sec. 17, and Scribed as follows: Begin ard Road No. 1018 which Southwest corner of said North 18°27' East 211.5	is 720.42 feed Sec. 17 and 57 feet: thence	Sec. 18, Twp nt on the We t North and running then s South 85°0
ine of 33.71 ine st 272 ast 192 oint be 558933	the France the France test Eas 2.36 fee 2.17 fee eing the recorde record	.W.M. des nklin-How t of the t; thence t to a po Southeas d in Vol. s of said	cribed as follows: Begin ard Road No. 1018 which Southwest corner of said	ning at a point is 720.42 feet is 720.42 feet is 7 feet; thence of Road No. and conveyed under Audito	Sec. 18, Twp nt on the We t North and running then s South 85°0 1018, said to Mike Last r's file No.
21 N., I line of 233.71 n West 272 East 192 oint be by deed 558933	the France the France test Eas 2.36 fee 2.17 fee eing the recorde record	.W.M. des nklin-How t of the t; thence t to a po Southeas d in Vol. s of said	cribed as follows: Begin ard Road No. 1018 which Southwest corner of said North 18°27' East 211.5 int on the said West lin t corner of a tract of 1 1159 of Deeds, Page 194 County; thence South al	ning at a point is 720.42 feet is 720.42 feet is 720.42 feet is 7 feet; then one of Road No. and conveyed in under Audito long said West	Sec. 18, Twp nt on the We t North and running then e South 85°0 1018, said to Mike Last r's file No. line of ros
el N., laine of 233.71 plant 272 est 192 eoint be 258933 est 192 est 193 est 1	the France the France test Eas 2.36 fee 2.17 fee eing the recorde record	.W.M. des nklin-How t of the t; thence t to a po Southeas d in Vol. s of said r less to	cribed as follows: Begin ard Road No. 1018 which Southwest corner of said North 18°27' East 211.5 int on the said West lin t corner of a tract of 1 1159 of Deeds, Page 194 County; thence South al	ning at a point is 720.42 feet is 720.42 feet is 720.42 feet is 7 feet; then one of Road No. and conveyed under Auditolong said West	Sec. 18, Twp nt on the We t North and running them s South 85°0 1018, said to Mike Last r's file No. line of roa
21 N., Ine of 233.71 per 272 East 192 coint be 2558933 East 192 Ea	the Fra feet Eas 2.36 fee 2.17 fee eing the recorde record t more o	.W.M. des nklin-How t of the t; thence t to a po Southeas d in Vol. s of said r less to	cribed as follows: Begin and Road No. 1018 which Southwest corner of said North 18°27' East 211.5 int on the said West lint corner of a tract of 1159 of Deeds, Page 194 County; thence South all place of beginning.	nning at a point is 720.42 feet is 720.42 feet is Sec. 17 and is 7 feet; then the of Road No. and conveyed is under Audito long said West	Sec. 18, Twp nt on the We t North and running them e South 85°0 1018, said to Mike Last r's file No. line of roa
line of 233.71 pest 272 East 192 oint be by deed .558933 .85 feet	the Fra feet Eas 2.36 fee 2.17 fee eing the recorde record t more o	.W.M. des nklin-How t of the t; thence t to a po Southeas d in Vol. s of said r less to	cribed as follows: Begin and Road No. 1018 which Southwest corner of said North 18°27' East 211.5 int on the said West lint corner of a tract of 1159 of Deeds, Page 194 County; thence South all place of beginning.	ning at a point is 720.42 feet is 720.42 feet is 720.42 feet is 7 feet; then one of Road No. and conveyed under Auditolong said West	Sec. 18, Twr nt on the We t North and running them e South 85°C 1018, said to Mike Last r's file No. 1ine of ros
line of 233.71 per 233.71 per 272 per	Rge. 7 E the Fra feet Eas 2.36 fee 2.17 fee eing the recorde record t more of Township	.W.M. des nklin-How t of the t; thence t to a po Southeas d in Vol. s of said r less to	cribed as follows: Begin ard Road No. 1018 which Southwest corner of said North 18°27' East 211.5 int on the said West lint terner of a tract of 1159 of Deeds, Page 194 County; thence South alphace of beginning. LEGAL SUBDIVISION	nning at a poil is 720.42 feet is 720.42 feet is 720.42 feet is 7 and 7 feet; then one of Road No. and conveyed under Auditolong said West	Sec. 18, Twp nt on the We t North and running them e South 85°0 1018, said to Mike Last r's file No. line of roa

Certificate of Water Right

The sale

THE TOTAL THE TO

Recorded in the office of State Supervisor
of Hydraulics, Olympia, Washington, in
Book No. 7 of Water Right
Certificates, on Page 3096 , on
the 30th day of July ,
1948
STATE OF WASHINGTON,
County of
I certify that the within was received
and duly recorded by me in Volume
of Book of Water Right Certificates, Page
on theday of
, 19

STATE PRINTING PLANT, OLYMPIA, WASHINGTON

CERTIFICATE RECORD	No. 14	PAGE	No. 6648
OTHER TOTAL TOTAL	#101	THUE	T10

STATE OF WASHINGTON, COUNTY OF.....

King

CERTIFICATE OF SURFACE WATER RIGHT

(In accordance with the provisions of Chapter 117, Laws of Washington for 1917, and amendments thereto, and the rules and regulations of the State Supervisor of Water Resources thereunder.)

This is to certify that	LAWRENCE G. GARN	gr.
ofSeattle	, State of	Washington , has made
proof to the satisfaction of the State S	Supervisor of Water Reso	ources of Washington, of a right to the use
of the waters ofunnamed spri	ing, a tributary	of Green River ,
with point or points of diversion within	the $\mathbb{N}_{4}^{1}\mathbb{S}\mathbb{E}_{4}^{1}$	
Sec, TwpN., R.	7 E., W. M., under	r and subject to provisions contained in
Appropriation Permit No. 61	issued by the St	ate Supervisor of Water Resources, and
that said right to the use of said waters	has been perfected in a	ccordance with the laws of Washington,
and is hereby confirmed by the State	Supervisor of Water R	esources of Washington and entered of
record in Volume, at Page	6648 , on the 22nd	day of, 19_56_
that the priority date of the right hereb	by confirmed is	August 17, 1949 ; that the
amount of water under the right here	by confirmed, for the fol	llowing purposes is limited to an amount
actually beneficially used and shall not	exceed 0.01 of a cul	bic foot per second for domestic
supply and 1.99 cubic feet per	second for fish pond	S
N2NW4SE4; also that port Road No. 1018; also that Green River, all in sec.	t portion of the NEAN	E1SW1, lying East of
use herein described, except as provid	led in Sections 6 and 7, C	ned is restricted to the lands or place of hapter 122, Laws of 1929. of Water Resources affixed this
22nd _day ofOctober	, 19. 56 .	mhwalky!
	5.24	State Supervisor of Water Resources.

Permit	No	0

Certificate of Surface Water Right

Recorded in the office of State Supervisor
of Water Resources, Olympia, Washington,
in Book No of Water Right
Certificates, on Page, on
theday of,
19
STATE OF WASHINGTON, County of
I certify that the within was received
and duly recorded by me in Volume
of Book of Water Right Certificates, Page
day of

STATE PRINTING PLANT, OLYMPIA, WASH.

O.K. Myw

	CERTIFICATE R	RECORD	No	8 ,	PAGE	No	3580	
STATE	OF WASHINGTON	COUNT	Y OF	King				

CERTIFICATE OF SURFACE WATER RIGHT


(In accordance with the provisions of Chapter 117, Laws of Washington for 1917, and amendments thereto, and the rules and regulations of the State Supervisor of Hydraulics thereunder.)

This is to certify that KING COUNTY WATER DISTRICT NO. 66	
of Black Diamond , State of Washington	, has made
proof to the satisfaction of the State Supervisor of Hydraulics of Washington, of a right	
the waters of an unnamed spring , a tributary of Green River	
with point or points of diversion within the SE ¹ / ₄ of SW ¹ / ₄ of	
Sec. 19, Twp. 21 N., R. 7 E., W. M., under Appropriation Permit 1	
issued by the State Supervisor of Hydraulics, and that said right to the use of said waters	
fected in accordance with the laws of Washington, and is hereby confirmed by the State	
Hydraulics of Washington and entered of record in Volume	
day of May , 1950; that the priority date of the right hereby	
August 22, 1949 ; that the amount of water under the right here	
for the following purposes is limited to an amount actually beneficially used and sha 2.93 cubic feet per second	
for the purpose of power	
Tot one parpose of parel	
place where such water is put to beneficial use, is as follows: SE ¹ / ₄ of SW ¹ / ₄ of Sec. 19, Twp. 21 N., Rge. 7 E.W.M.	
The right to the use of the water aforesaid hereby confirmed is restricted to the land use herein described, except as provided in Sections 6 and 7, Chapter 122, Laws of 1929. WITNESS the seal and signature of the State Supervisor of Hydraulius affixed this.	
of May , 19 50 Chus La	than
State Supervisor o	f Hydraulics.
ENGINEERING DATA	

Certificate of Surface Water Right

Recorded in the office of State Supervisor
of Hydraulics, Olympia, Washington, in
Book No8 of Water Right
Certificates, on Page 3580 , on
the 19th day of May
19.50
STATE OF WASHINGTON,
STATE OF WASHINGTON, County of
I certify that the within was received
and duly recorded by me in Volume
of Book of Water Right Certificates, Page
day of
, 19

STATE PRINTING PLANT, OLYMPIA, WASH.



Be sure to show distance and bearing of point of diversion from nearest 40-acre corner. Also traveling directions from nearest town on main highway.

Scale: 1 inch = 800 feet.

See Mr. Cobb, Mr. Mills or Mr. at Black Diamond for assistance in locating the springs.

Intakes 550' N 350' E of S 4 Corner

" 350' N 575' " " " " "

Sec. 19 Twp. 21 N. R. 7 EW M

N CONSERVATION & DEVELOPMENT WATER DISTRICT PROPERTY $\mathbb{W}_{\frac{1}{2}}^{\frac{1}{2}}$ of $\mathbb{S}\mathbb{E}_{\frac{1}{2}}^{\frac{1}{2}}$ of $\mathbb{S}\mathbb{W}_{\frac{1}{2}}^{\frac{1}{2}}$ except N 100 Ft SW1 of SE1 S 250 Ft of SW1 of NW1 of SE1 TURBINE S

Be sure to show distance and bearing of point of diversion from nearest 40-acre corner. Also traveling directions from nearest town on main highway.

Scale: 1 inch = 800 feet.

Intake Spring No 1 350 Ft N and 575 Ft W of S & Corner Intake Spring No 2 550 Ft N and 350 Ft W of S & Corner Intake Spring No 3 to be determined at future date

CERTIFICATE RECORD No. 16 , PAGE No. 7616

STATE OF WASHINGTON, COUNTY OF King

CERTIFICATE OF SURFACE WATER RIGHT

(In accordance with the provisions of Chapter 117, Laws of Washington for 1917, and amendments thereto, and the rules and regulations of the State Supervisor of Water Resources thereunder.)

ofEnumclaw	, State of, has made
proof to the satisfaction of the State	Supervisor of Water Resources of Washington, of a right to the use
of the waters ofDeep Creek	, a tributary of,
with point or points of diversion with	hin the SEINEI
Sec29	R
Appropriation Permit No.	11477 issued by the State Supervisor of Water Resources, and
that said right to the use of said water	ers has been perfected in accordance with the laws of Washington,
and is hereby confirmed by the Sta	te Supervisor of Water Resources of Washington and entered of
record in Volume16, at Page	7616 on the 22nd day of September , 19.59
that the priority date of the right her	reby confirmed is May 25, 1959 ; that the
amount of water under the right he	reby confirmed, for the following purposes is limited to an amount
actually beneficially used and shall n	ot exceed 0.15 of a cubic foot per second.
	e irrigation of fifteen acres and continuously for
A CONTRACTOR OF THE PROPERTY O	ler such right to which the water right is appurtenant, and the
place where such water is put to be	
place where such water is put to be.	notice as as journey.
Plot NEL .	tec. 29, T. 21 N.,R. 7 E.W.M.
22 01 1124 2	
The right to the use of the wat	er aforesaid hereby confirmed is restricted to the lands or place of
	vided in Sections 6 and 7, Chapter 122, Laws of 1929.
	re of the State Supervisor of Water Resources affixed this 22nd
	re of the State Supervisor of Water Resources affixed this

Permit No.

Certificate of Surface Water Right

Recorded in the office of State Supervisor
of Water Resources, Olympia, Washington,
in Book No of Water Right
Certificates, on Page, on
the day of,
19
STATE OF WASHINGTON,
County of
I certify that the within was received
and duly recorded by me in Volume
of Book of Water Right Certificates, Page
on theday of
, 19
STATE PRINTING PLANT, OLYMPIA, WASH.

		18

CERTIFICATE RECORD No. 23 , PAGE No. 11056

STATE OF WASHINGTON, COUNTY OF King

CERTIFICATE OF SURFACE WATER RIGHT

(In accordance with the provisions of Chapter 117, Laws of Washington for 1917, and amendment thereto, and the rules and regulations of the Department of Water Resources.)

and regulation	ons of the Department of Water Resources.)	
This Is to Certify That	PALMER WATER ASSOCIATION	
of	Palmer, Washington	, has made
	ment of Water Resources of a right to the use of	
	, with point of diversion within ELSE	
	. , W.M. for the purpose(s) of group	
domestic supply	under and specific	cally subject
to provisions contained in approp	riation Permit No. 15614 iss	sued by the
Department of Water Resources, and t	hat said right to the use of said waters has been j	perfected in
accordance with the laws of Washington	on, and is hereby confirmed by the Department of	f Water Re-
sources and entered of record in Volu	me23, at Page 11056; that the priority of the r	right hereby
confirmed dates from September 2	5, 1968; that the quantity of water under the r	right hereby
confirmed, for the aforesaid purposes i	s limited to an amount actually beneficially used a	nd shall not
supply, continuously each year for	4 acre-feet per year, during entire year f 6 homes; plus 1 acre-foot per year for comm	unity hall,
A description of the lands to which	such surface water right is appurtenant is as foll	lows:
Area served by Palmer Water Associ T. 21 N., R. 7 E.W.M.	ation, within SE\SE\ of Sec. 10 and NE\NE\ o	f Sec. 15,
of use herein described, except as pro-	aforesaid hereby confirmed is restricted to the larvided in RCW 90.03.380 and 90.03.390. It is specifically subject to relinquishment for nonuse	
WITNESS the seal and signature	e of the Assistant Director, Division of Water M	Aanagement,
Department of Water Resources, affixe	d this 6th day of May	, 19. 7 0
	Hen the find	

Engineering Data

Assistant Director
Division of Water Management
Department of Water Resources

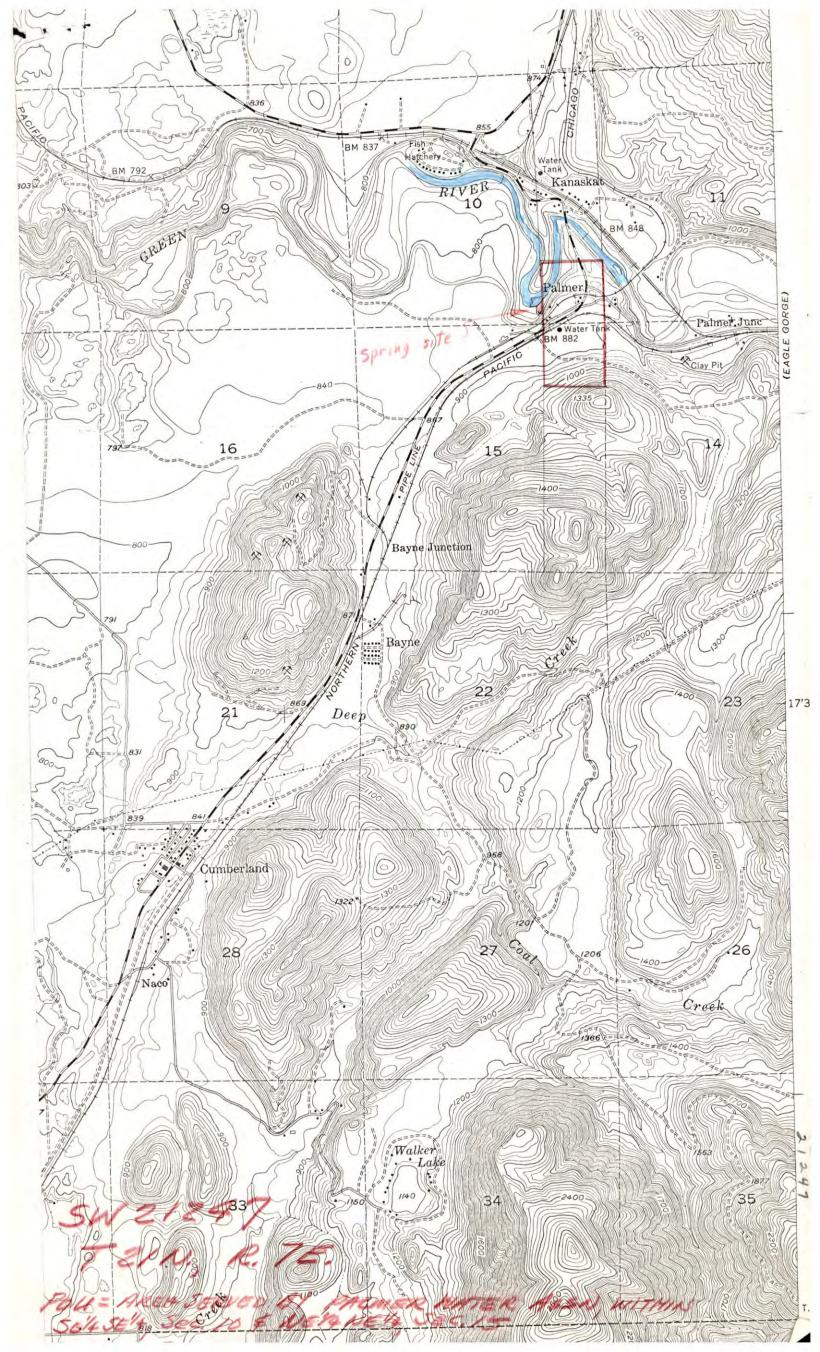
of 100 3

Permit	No
--------	----

Certificate of Surface Water Right

Recorded in the Departme	ent of Water
Resources, Olympia, Washing	ton, in Book
No of	Water Right
Certificates, on Page	, on
the day of	
19	
STATE OF WASHINGTON, County of	}ss.
County of]
I certify that the within a	was received
and duly recorded by me in V	olume
of Book of Water Right Cert	ificates, Page
on the	day of
	, 19

STATE PRINTING PLANT, OLYMPIA, WASHINGTON



		1	١			
					il.	
					100	W.E.
	1					
					INTE	12.00
						10,32
			- 1			
 	!					
	100					
	i 					
				-		Χ

Show by a cross (X) the location of point of diversion (surface water source) or point of withdrawal (ground water source). For ground water applications, show by a circle (O) the locations of other wells or works within a quarter of a mile.
 Indicate traveling directions from nearest town.

Scale: 1 inch = 800 feet (each small square = 10 acre	Scale:	1 ir	ich =	800	feet	(each	small	square	=	10	acre
---	--------	------	-------	-----	------	-------	-------	--------	---	----	------

THIS AREA	(RED	OUTLINE) IS PO.	D SITE, ONLY

REPORT OF EXAMINATION

Date of application Sept. 25, 1968 Date of examination November	21, 1968Application No. 21247
Name Palmer Water Association Address	Palmer, Washington
Quantity applied for 0.07 c.f.s. Use Group domestic sup	ply
Source of appropriation Unnamed spring T	ributary of Green River
Legal sub. ELSELSWISEL Sec. 10 Twp. 21 N.	Rge. 7 E. County King
Meanwake estimated quantity 0.15 cubic foot per second	Probable low flow 0.10 c.f.s.
Quantity previously appropriated: W.T. Q CWT.	O E.T. 0
Other use made of water None	
Diversion works contemplated or observed Catch basin at headwa	
Other equipment Electric 3 HP pump and pipeline to pl	
Irrigable acreage: Planned Present	Feasible
Other water rights appurtenant to this land	
Progress of project Complete	
Protests None	
Quantity recommended (total) 0.07 c.f.s., Irrig. 5 acre-feet per year	Group Dom 0.07 c.f.s. 5 acre-feet per year
Power Municipal	
Department of Fisheries and Game report See below	
Special remarks and provisions:	
In accordance with the recommendations of the Depar	tments of Fisheries and

In accordance with the recommendations of the Departments of Fisheries and Game, the permit shall be issued subject to the following provision: Diversion intake shall be tightly screened at all times with wire mesh having openings with dimensions not greater than .125 (1/8) inch.

The water requirement for group domestic supply is based on a water duty of 0.01 cubic foot per second for each unit, or 0.07 cubic foot per second for 7 units. The annual requirement is based on a maximum need of 2/3 acre-foot for each home, or 4 acre-feet annually for 6 homes, plus 1 acre-foot annually for the community hall.

In accordance with Section 90.03.290 RCW, I find that there is water available for appropriation from the source in question and that the

diversion proposed in the application will not impair existing rights or be detrimental to the public welfare. Therefore, permit should issue as recommended above, subject to existing rights and indicated provisions.

Signed at Olympia, Washington this 5 day of February, 1969

DEAN WOOD, Inspector
Division of Water Management

CERTIFICATE OF CHANGE OF PURPOSE OF USE OF WATER

In accordance with the provisions of Chapter 117, Laws of Washington for 1917, and amendments thereto, and rules thereunder of the State Supervisor of Division of Water Resources.

Washington, has complied with all of the requirements of Section 90.28.090 Revised Code of Washington, and is hereby granted a permit to change the purpose of use of waters of Deep Creek, an unnamed stream and Lake Isabel, in the amount of 0.256 second-foot as granted in Water Right Certificate No. 7195; that such water had been used for the purpose of irrigation during the period from April 15 to October 1, on the BENET Sec. 29, T. 21 N., R. 7 E.W.M.

That the purpose of use has been changed to: irrigation during the same described period and continuously for fish propagation on the same lands as described above, all within King County, Washington.

WITHESS THE SEAL and SIGNATURE of the Supervisor of the Division of Water Resources of the State of Washington, affixed this 5 day of May, 1959.

M. G. WALKER, Supervisor DIVISION OF WATER RESOURCES

RECORDED: Vol. 2, Page 571 Records of Change of Purpose of Use of Water.

ENGINEERING DATA

٠ ،

• .		. Ko. 186	A-+-	10M	54076.		~		SE	CTIO	n Pl	137		\bigcirc			• .			- () () () () () () () () () (
				Sec.		2.2.		eonste	Twp.	/*********	2.1	·Greenses	N.R.	riversort	7.E.K.	102	-	<u>, 1</u>				
					3. *******	1	Tanga tangga		, ,,,,,,,,,,,,,,,,,,,,,,,,,,,,,,,,,,,,		N .	nade de boar e a aq		LAK		_	T	٠٠ د ۲ د د د	-			
· · · · · · · · · · · · · · · · · · ·	Andreas (Blim and Andreas			: · :	٠.		-	, .			1	-			eac	-		7				
						•			-	<u> </u>							7	<u> </u>			(Z. 7k	
· ·· ···	······································				·		man to suppress the state of	ever v	* ***						Personal			5	_/	***************************************		
5.	7				÷						e de la companya de l	· ;		`		1.,1 		CRE	e.			
. •			and the state of	progra untilizado	-					31	1) 1)	, and the same of				0000						
	W		ar dia narabana	an had delta and a	alkan i saar la saa		. 	•		:		an saku untariansi k	1	7)						
ree.	-	E		-	u- at e data mengantan da	-				-	· · · · · · · · · · · · · · · · · · ·	\neg		1			+					*
	::	<u> </u>									•			Fallent Philips C						*		-2
	·	4 4 4 4 4 4 4 4 4 4 4 4 4 4 4 4 4 4 4			. ,								DEET						· · · · ·	And the second s		
7 H.S			<u> تعریح</u>		5 0	,, <u> </u>		***************************************	*	Carrier or Comme	is C	1	a despectation of the second		μ. 3π-νο,	,			; ==	The second second		
									t	,	Š					eas partors		to But North trees	======================================	1		
-		tions i	e sure Troug d	to she teares	rw dist	OÚ SE PECO (nd ba ld als	earing ighwa	e of poi	nt of d	liversion inch = 6	from 1 10 feet	nearest 60	}-2070	COTING	r. Als	o tra	vellag	ii Ha	:		
		imper existence			water and the	en maria esperante								renter a test at	- CEP/	REC	CEI	CONSE				
	* ***	geranderen der er e	energy and development		The second secon		The second of the second		Arand-Iran (St. Percon	s ·-	\$186 \$ \$100 . IS	apadro Gan gor, na Ara	a deserción de la composición del composición de la composición de	Ą. ?	N. Pip		ון ויף ו	1 195		M.	u.	
			a en gamen	Se l'As montes						في ^د شاهد في المراجعة	سند و پورس	5 - 1 - 1 - 1 - 1 - 1 - 1 - 1 - 1 - 1 - 1	times sandares à	ر دو در مناسق		Abilitizativibali il		egament mem	i unasaz • m	OBEL		

υ. .

1,1

Teleprones Office Union 5-4343 Cestrence Taylor 5-480A

ADOLL B. ENGLUND

-Lawyer-

JENSEN BUILDING
ENUNCIAN, WASHINGTON

March 9th, 1959.

RECEIVED
DEPARTMENT OF CONSERVATION

MAR 1 1 1959

M.G. Walker, Supervisor, Division of Water Resources, Department of Conservation & Development, 335 General Administration Building, Olympia, Washington.

Attention: Glen H.Fielder, Deputy Supervisor, Division of Water Resources.

In re: Surface Water Right No. 7195 EiNEt, Sec. 29, Twp. 21 No. . R. 7 EMM

Dear Sir:

Thanks for your prompt reply to my recent letter.

The unnamed creek has run from Deep Creek, across a portion of the above land, for a period of many years prior to 1900, as far as I can determine. It occurs to me that it has established its existence by open, notorious, continuous and adverse pessession, It is the only stream running into Lake Isabel. However, over the years, it had filled with brush, weeds, and particularly silt, to such extent that it was overflowing the big meadow at every high water, with disastrous results. Something simply had to be dom, and the but to straighten it, which I did. It never occurred to me until a few days before I wrote you that it might be necessary to have a water permit on the pond for year around use, consequently the letter.

As for now, I think that I will ask only for permission, based on what I have already been allowed. Later on I would like to file an application for the use of an additional 0.1 C.F.S., which should protect me adequately. Would the application for additional water in any way jeapordise what I now have? Presently I have lost my notes on the locations, so I will have to make my measurements again as to 5 and 6, and the project is already in operation, so there will be no additional cost of construction.

As a matter of information only, the fish detail is not a commercial project.

Very sincerely yours

ABE:ede



DEPARTMENT OF WATER RESOURCES DIVISION OF WATER MANAGEMENT

PEOSIVED DEPARTMENT OF ECOISOY

WATER RIGHT CLAIM

JUK 15 73 0 4 1 1 2 8

CASH__OTHER_ ZKOKE

MI. NAME CUCKS	
ADDRESS POBUX 368	
Cumbon/ANd, W/N CODE 9801	5
2. SOURCE FROM WHICH THE RIGHT TO TAKE AND MAKE USE OF WA	
19	(SORFACE OR GROUND WATER)
A. IF GROUND WATER, THE SOURCE IS	W.R.I.A(LEAVE BLANK)
B. IF SURFACE WATER, THE SOURCE IS	
3. THE QUANTITIES OF WATER AND TIMES OF USE CLAIMED:	
A. QUANTITY OF WATER CLAIMED 28 6 9 m	PRESENTLY USED 146pm
A. QUANTITY OF WATER CLAIMED 28 6 9 M (CUBIC FEET PER SECTION OF S	COND OR GALLONS PER MINUTE) PRESENTLY USED 26 A/A
C. IF FOR IRRIGATION, ACRES CLAIMED	ET PER VEAP) PRESENTLY IRRIGATED
D. TIME(S) DURING EACH YEAR WHEN WATER IS USED:	
4. DATE OF FIRST PUTTING WATER TO USE: MONTH	variety YEAR 1900
5. LOCATION OF THE POINT(S) OF DIVERSION/WITHDRAWAL:	
FEET FROM THE	CORNER OF SECTION
BEING WITHINOF SECTION 28 T. 21	N. R. 7E (E.O.W.) W.M.
IF THIS IS WITHIN THE LIMITS OF A RECORDED PLATTED PROPERTY.	
TOWN SITE OF CAMPOINON	,
6. LEGAL DESCRIPTION OF LANDS ON WHICH THE WATER IS USED:	i i
LOTS 6-7-8-9-10-11	DE Block 2
of Cumb-olows	SIGUA
	· ·
	COUNTY KiNG
7. PURPOSE(S) FOR WHICH WATER IS USED: Dome To	h: vive
	1
8. THE LEGAL DOCTRINE(S) UPON WHICH THE RIGHT OF CLAIM IS BA	SED. 7 1991 CON (451 C) (1
DO NOT USE THIS SPACE	I HEREBY SWEAR THAT THE ABOVE INFORMATION IS TRUE AND
THE FILING OF A STATEMENT OF CLAIM DOES NOT CONSTITUTE AN ADJUDICATION OF ANY CLAIM TO THE RIGHT TO USE OF WATERS AS BETWEEN THE WATER USE	ACCUPATE TO THE BEST OF MY KNOWLEDGE AND BELIEF
CLAIMANT AND THE STATE OR AS BETWEEN ONE OR MORE WATER USE CLAIMANTS AND ANOTHER OR OTHERS. THIS ACKNOWLEDGEMENT CONSTITUTES RECEIPT FOR THE FILING-FEE.	DATE 4/2/73
DATE RETURNED REGISTRY NUMBER THIS HAS BEEN ASSIGNED	IF CLAIM FILED BY DESIGNATED REPPESENTATIVE PRINT OR TYPE FULL NAME AND MAILING ADDRESS OF AGENT BELOW
WATER RIGHT OF MREGISTRY NO.	
Jul 61300	2
ASSISTANT DIRECTOR OF WATER WATER WATER DEPARTMENT OF WATER PROCESSES	ADDITIONAL INFORMATION RELATING TO WATER QUALITY AND/ OR WELL CONSTRUCTION IS AVAILABLE

State of Washington Department of Ecology



RECEIVED BEPARTMENT OF ECOLOGY

OCT 16 73 0 5 4 7 8 i

CASH__OTHER__NONE

Water Right Claim Name Robert

Water Right Claims Registration

	(Short Form) 🗶 🕖
Address 33/22 2935 Ave S	E.
Encinclau Zip Code 98022	Phone No. 746-2722
1) Source from which the right to take and make use of water	is claimed: Surface Water Ground Water
if surface water, please indicate source; give name if known	1:
(River, stream, lake,)	
(River, stream, lake,	pond, spring, etc.)
2) I st pose(s) for which water is used:	,
☑ Domestic ☐ Stockwatering ☐ Irrigation (lawn and	garden) Other Use (specify)
3) Legal description of lands on which water is used: Beq	on E. Man For Illia II
18 83. 80 N 7 3/3 21 E CT	SIN CON AT PO H 11
E. 11190 OT Sq. Kd 360 th. S	86° 20 E to Commo 10"
The Sty alg so kiven to	N/4 Mon of sol ed 1/2 ml
alg sd Brown of Bluff to	1 L C C C C C
E of beg th N 86° 20' U	pl searing 2 86 50.
Coal & Mineral Rights If located within the limits of a recorded platted property:	u to beg less
LotBlockof	-
In addition, please indicate Sec. 17. T. 21. N., R.	(Give name of plat or addition) ZEE/W, W.M.
County in which lands are located King	
DO NOT USE THIS SPACE	I hereby swear that the above information is true and accurate
The filing of a statement of claim does not constitute an advideo	to the best of my knowledge and belief.
use claimant and the state or as between one or more use claimant	X Robert & Elder
and another or others. This acknowledgment constitutes receipt for the filing fee.	Date 10 / 13 / 73
Date Registered This has been assigned Water Right Claim Registry No.	If claim filed by designated representative print or type full name and mailing address of agent below.
№ 673042884	
Director, Department of Ecology	Additional information relating to water quality and/or well construction is available.
John Mily	The second is available.

A FEE, OF \$2,00 MUSE ACCOMPANY THIS WATER RIGHT CLAIM.

ORIGINAL DOF

Return all three copies with carbons intact, along with your fee to: Department of Ecology, Water Right Claims Registration, Olympia, Washington 98504

State of Washington Department of Ecology

RECEIVED.
DEPARTMENT OF ECOLOGY

May 674096987

Water Right Claims Registration




Water Right Claim	CASH_OTHER_\HONE
Name MATT D SARDAROV Address 30329 SF 352	<i>\$9</i>
ENUMCIAN WASH Zip Code 98022	Phone No. 286-2572
1) Source from which the right to take and make use of water is claimed: X Surface If surface water, please indicate source; give name if known: HYDE LAKE	Water Ground Water
(River, stream, lake, pond, spring, etc.) 2) Purpose(s) for which water is used:	
Domestic	(specify)
3) Legal description of lands on which water is used: $20-21-07$ $20-21-07$ $51/2 \text{ of } 51/2 \text{ of }$	
POR OF E 1/2 THOF LY EI SH LN OF LAKE HYDE LES	1 V i Ail W
If located within the limits of a recorded platted property: Lot	-
In addition, please indicate Sec. 20 T. 21 N. R. 75 (Give name of property) in which lands are located.	plat or addition)
tion of any claim to the right to use of waters as between the water use claimant and the state or as between one or more use claimants the filing fee. Date Parisan American Constitutes and adjudication of the right to use of waters as between the water and another or others. This acknowledgment constitutes receipt for Date 2007.	Ly4
Director, Department of Ecology Additional information well construction is a	on relating to water quality and/or vailable.

Return all three copies with carbons intact, along with your fee to: Department of Ecology. Water Right Claims Registration. Olympia, Washington 98504

ORIGINAL DOE

State of Washington Department of Ecology



Water Right Claims Registration

Water Right Claim



6-2903

Name JOHN MANSON	99
Address 3/0/7 S E 3544 St.	,
ENUMCLAW, WA. zip Code 98022	Phone No 46 - 296
1) Source from which the right to take and make use of water is claimed: 👌	Surface Water Ground Water
If surface water, please indicate source; give name if known:	· ·
JAN DEEP CREEK, STREAM	
(River, stream, lake, pond, spring, etc.)
2) Purpose(s) for which water is used:	

	(River, stream, lake, pond, spring, etc.)
2)	Purpose(s) for which water is used:
	☐ Domestic ☐ Stockwatering ☒ Irrigation (lawn and garden) ☐ Other Use (specify)
3)	Legal description of lands on which water is used: KING COUNTY NE NW
	SECTION 28 TOWNSHIP 21 N RANGET
	If located within the limits of a recorded platted property: Lot 25 Block 10 of CUNBERLAND TownsHip (Give name of plat or addition)
•	In addition, please indicate Sec. 2.8 T2/8 N. R. 7 E E.W. W.M.
	County in which lands are located KingCouNTy

DO NOT USE THIS SPACE

The filing of a statement of claim does not constitute an adjudication of any claim to the right to use of waters as between the water use claimant and the state or as between one or more use claimants and another or others. This acknowledgment constitutes receipt for the filing fce.

Date Registered

This has been assigned Water Right Claim Registry No.

ÚCT 2874086418

Director, Department of Ecology

I hereby swear that the above information is true and accurate to the best of my knowledge and belief.

If claim filed by designated representative print or type full name and mailing address of agent below.

35 th Still

Additional information relating to water quality and/or well construction is available.

A FEE OF \$2.00 MUST ACCOMPANY THIS WATER RIGHT CLAIM

Return all three copies with carbons intact, along with your fee to: Department of Ecology, Water Right Claims Registration, Olympia, Washington 98504

ORIGINAL DOE

State of Washington Department of Ecology Water Right Claims Registration Water Right Claim 2.5. QuivilleT AL ALIF. AUR S.W. WASh Zip Code 98136 If surface water, please indicate source; give name if known: UNBAMED (River, stream, lake, pond, spring, etc.) 2) Purpose(s) for which water is used: Domestic Stockwatering Irrigation (lawn and garden)
Other Use (specify) 3) Legal description of lands on which water is used:_ see Schelule A attached hereto y this reference made a If located within the limits of a recorded platted property: Block (Give name of plat or addition) In addition, please indicate Sec. E/**S**. W.M. County in which lands are located. I hereby swear that the above information is true and accurate DO NOT USE THIS SPACE est of my knowledge and belief The filing of a statement of claim does not constitute an adjudication of any claim to the right to use of waters as between the water use claimant and the state or as between one or more use claimants and another or others. This acknowledgment constitutes receipt for the filing fee. If claim filed by designated representative print or type full This has been assigned Water Right Claim Registry No. Date Registered name and mailing address of agent below. MAY 2375 16 1580

ORIGINAL DOE

A FEE OF \$2.00 MUST ACCOMPANY THIS WATER RIGHT CEAIM

well construction is available.

Additional information relating to water quality and/or

Return all three copies with carbons intact, along with your fee to: Department of Ecology, Water Right Claims Registration, Olympia, Washington 98504 Those portions of the Bouthwest Quarter (EUM) of Section Esventeen (17), Rounchip Eventy-One (21) Forth, Round Baven (7) E. V. II. and of the Northwest Quarter (WW) of Section Eventy (20), Counchip Eventy-One (21) Horth, Esuge Seven (7) E. V. II., Generated as follows:

Esginning at a point in the Nectorly vargin of the Franklin-Foverd County Road No. 2018 thich is 361.14 feet North and 1436.60 feet East of the Southwest corner of the raid Section 17, said noint being identical with the Southwest corner of a tract of land herotofore convered by deed to Bick Craine and Becoic Craine, his wife, and running thence North 75°30' Veet, along the said Craine South line, a distance of 350 feet to the East Bank of Green River; thomee in a Southwesterly direction, along said East Eark, to an intersection with the South line of said Section 17; thomee in an Insterly direction, along the said South line of Section 17, to a point 939.5 feet Pasterly of the Southwest corner of said Section 17; thomee South 57°45' East a distance of 209.0 feet, more or less, to an intersection with the West line of said Franklin-Howard read, to the point of beginning, containing 3.5 acres of land, more or less; ALSO

Regioning at a point in the Fasterly margin of the Franklin-Roward County Read No. 2018 which is 363.60 fast North and 1496.55 feet Fast of the Southwest corner of the said Scatica 17, and point being identical with the Southwest corner of a first of land heretofore conveyed by deed to high Craims and Read Craims, his wife, and running thence in a Southerly, Earthwesterly, Easterly and Northerly direction along the Hasterly margin of the Franklin-Roward County Read No. 1918 and the Northerly and Westerly margin of a commetting read established by authority of the County Commissioners of King County to connect the said Franklin-Roward Read and the F. Nelto Read No. 194 to a point in the said West margin which bears North 87°39'03" East From the yount of beginning, thomas South 87°39'03" West We the point of beginning, containing .5 acres of land, more or less.



STATE OF WASHINGTON DEPARTMENT OF ECOLOGY WATER RIGHT CLAIMS REGISTRATION

WATER RIGHT CLAIM

1. NAME R. S. QuINILL, eTAL	CONTROL OF THE PROPERTY OF THE
ADDRESS 8418 CALIF. Aue. S.W	<u> </u>
SEATTLE, WASh. CODE 98136	PHONE NO. 935 + 1088
2. SOURCE FROM WHICH THE RIGHT TO TAKE AND MAKE USE OF WATER IS CLAIMED SURFACE WATER	
	W.R.I.A. (SURPACE OR GROUND WATER)
A. IF GROUND WATER, THE SOURCE IS	(LEAVE BLANK)
B. IF SURFACE WATER, THE SOURCE IS SPRING (UN	(NAMED)
3. THE QUANTITIES OF WATER AND TIMES OF USE CLAIMED:	
A. QUANTITY OF WATER CLAIMED 10 CFS	PRESENTLY USED
	PRESENTLY USED
C. IF FOR IRRIGATION, ACRES CLAIMED 2	
D. TIME(S) DURING EACH YEAR WHEN WATER IS USED: MAY-O CONTINUOUSIY FOR OTHER USE	CTOBER FOR IRREGATION
4. DATE OF FIRST PUTTING WATER TO USE: MONTH	S AND CAMP GROUND YEAR
5. LOCATION OF THE POINT(S) OF DIVERSION/WITHDRAWAL: 140	0 FEET N AND 1400
FEET E FROM THE S. W.	CORNER OF SECTION
BEING WITHIN NE 14 5 W 14 OF SECTION 1	7, T, N., R(E.ORW.) W.M.
IF THIS IS WITHIN THE LIMITS OF A RECORDED PLATTED PROPERTY, LOTBLOCKOF	
(GIVE NAME OF PLAT OR ADDITION)	
6. LEGAL DESCRIPTION OF LANDS ON WHICH THE WATER IS USED:	
(See Schedule A AT	TAChed here To
(See Schedule A ATTAChed here To AND BY This Reference Made	
A PART THEROF)	
COUNTYKING	
7. PURPOSE(S) FOR WHICH WATER IS USED: IRRIGATION DOMESTIC RESTAURANT, AND CAMPGROUND 8. THE LEGAL DOCTRINE(S) UPON WHICH THE RIGHT OF CLAIM IS BASED: APPROPRIATION AND OR	
8. THE LEGAL DOCTRINE(S) UPON WHICH THE RIGHT OF CLAIM IS BASE	D. APPROPRIATION AND/OR
	HEREBY SWEAR THAT THE ABOVE INFORMATION IS TRUE AND
THE FILING OF A STATEMENT OF CLAIM DOES NOT CONSTITUTE AN ADJUDICATION OF ANY CLAIM TO THE RIGHT TO USE OF WATERS AS BETWEEN THE WATER USE	ACCURATE TO THE BED OF MY KNOWLEDGE AND BELIEF.
CLAIMANT AND THE STATE OR AS BETWEEN ONE OR MORE WATER USE CLAIMANTS AND ANOTHER OR OTHERS. THIS ACKNOWLEDGEMENT CONSTITUTES RECEIPT FOR THE FILING FEE.	DATE LUNE 21. 1974
DATE RETURNED THIS HAS BEEN ASSIGNED	F CYAIM FILED BY DESIGNATED REPRESENTATIVE, PRINT OR TYPE
MAY 2375 6 58	
DIRECTOR - DEPARTMENT OF ECOLOGY	ADDITIONAL INFORMATION RELATING TO WATER QUALITY AND/ OR WELL CONSTRUCTION IS AVAILABLE.

A FEE OF 52.00 MUST ACCOMPANY THIS WATER RIGHT CLAIN

RETURN ALL THREE COPIES WITH CARBONS INTACT, ALONG WITH YOUR FEE TO: DEPARTMENT OF ECOLOGY WATER RIGHT CLAIMS REGISTRATION OLYMPIA, WASHINGTON 98504

(1 af 3)

That portion of the southwest quarter of Section seventeen (17), township twenty-one (21) north, range seven (7) east, W.M., described as follows: Beginning at a point 1296.23 feet north and 984.56 feet east of the south-west corner of said section; thence North 88°24' West 90 feet, more or less, to the left bank of Green River; thence northeasterly along said left bank 1600 feet, more or less; thence south 1435 feet, more or less to a point on the north line of the F.Nolte Road No.194, which is 908.84 feet north and 1670.60 feet east of the southwest cerner of said section; thence northerly along said north line to a point 1278.22 feet north and 1403.47 feet east of the southwest corner of said section; thence east 21.78 feet; thence north 4°12' west 226.41 feet; thence west 64.17 feet; thence south 4°12' east 112.48 feet to the north line of Franklin-Howard Road No. 1018; thence Westerly along said north line on a curve to the left, having a radius of 163.25 feet a distance of 292.3 feet; thence south 51°13'40" West 145.5 feet, mow or less, to point of beginning, EXCEPTING, however all coal and minerals of every nature whatsoever in said land, and subject to the right of Pacific Coast Coal Company, of The Pacific Coast Company and of Bankers Trust Company, as Trustee, their successors and assigns, forever, to explore, examine and prospect said land for such minerals and to dig, mine, excavate and carry away such minerals as may be found therein, without liability for any loss or damage due to subsidence of the soil or arising in any manner out of mining operations carried on in said land.

Schelule A (243)

Freel A:

That part of the southwest quarter of section seventeen (17), township twenty-one (21) north, runge seven (7) east W. M., cescribed as follows:

Seginning at a point on the brow, of the bluff overlooking Green River, which is 1296.23 feet north and 964.56 feet east of the southwest corner of said section 17, and running thence north 51° 13° 10° east 145.5 feet, incre or less, to a point on the northerly line of the 60 feet right of way of read \$1016, commonly known as the "Franklin-Roard Connection Road"; thence following said right of way line in a southerly direction on a curve to the left having a radius of 163.25 feet a distance of 140.8 feet; thence south 12° 17° east 229.49 feet; thence on a curve to the right having a radius of 113.2h feet a distance of 133.6 feet; thence south 54° 16° west 33.26 feet to a point on the brownof the bluff everlooking Green River, being a point on said northerly right of way line expesite County Engineer's Station \$386 plus 67, same being the northeasterly end of the steel span of bridge \$1018-A; thence following along said brow of bluff in a northerly direction 150 feet, more or less; to the point of beginning, containing 0.973 of an acre, more or less;

Parcel B:

Also beginning at a point on the southerly line of the right of way of said County roud opposite County Engineer's Station 3% pius 67, the same being the northeosterly end of the steel span of Dridge #1016-A, said point of beginning being 837.12 feet north and 1089.74 feet cast of the southeest corner of said section seventeen (17), township twenty-one (21) north, range seven (7) east %. H., and running thence north 83° 41° cast 280 feet nore or less, to a point in the westerly line of the right of way of said county road; thence following said line of right of way in a northerly direction on a curve to the right having a radius of 313.27 feet, a distance of 45 feet, more or less, to a point of reverse curve; thence on a curve to the left having a radius of 328.17 feet, a distance of 171.83 feet; thence north 12° 17° west 230.43 feet; thence on a curve to the left having a radius of 103.25 feet a distance of 324.4 feet; thence south 12° 17° east 229.49 feet; thence on a curve to the right having a radius of 173.24 feet a distance of 204.40 feet; thence south 54° 46° west 33.26 feet to the point of beginning, containing on 2.491 acres, nore or less;

Parcel C:

Also that part of the southwest quarter of section seventeen (17), township twenty-one (21) north, range seven (7) east, W. H., described as follows:

Beginning at a point on the brow of the bluff overlooking Green River, which is 1296.23 feet north and 984.56 feet east of the southest corner of section 17, said point being identical with the point of beginning of parcel heretofore deeded to Bessie W. Craine, and running thence along said brow of bluff in a southerly direction 500 feet, more or less, to a point on the southerly line of the right of way of County Read \$1018 exposite Engineer's

Schedule A (343)

Station 386 plus 67, said point being 837.12 feet north and 1089.74 feet east of the southwest corner of said section 17; thence north 83° 41 feat 200.00 feet to the west line of the right of way of said county road, thence southarly along said line of right of way on a curve to the left having a radius of 313.27 feet a distance of 97.2 feet; thence south 8° 50° east 379.27 feet; thence on a curve to the right having a radius of 328.17 feet a distance of 24.5 feet; thence north 75° 30° west 350 feet; more or less, to the east bank of Green River; thence following up the said east bank 900 feet, more or less; to a point south 51° 13° 10° west of the point of beginning; thence north 51° 13° 10° cast 100 feet, more or less, to a point of beginning, save and except the 60 foot right of way of said County Read \$1018, containing 1.00 acres, more or less;

Parcel D:

That part of the southwest quarter of section seventeen (17), township twentyone (21) north, range seven (7) east W. M., described as follows: Beginning
at a point on the east line of the right of way on the Franklin-Howard Read
#1018, said point being 363.60 feet north and 1196.13 feet east of the
southwest corner of said section 17, and running thence north 27° 39° 03°
cast 255.11 feet to the center line of old road; thence north 21° 30° west
210.79 feet along said center line of old road; thence north 00° 11° west
270.00 feet, more or less, along said center line of old road to the south
line of the right of way of the F. Nolte Read #19h; thence northwesterly
along the said line of right of way 375.0 feet, more or less, to the east
line of the right of way of said Franklin-Howard Road #1018; thence southerly
along said line of right of way 800 feet, more or less, to the point of
beginning, subject, however, to the right of the public to the use of the old
road aforesaid for highway purposes;

Parcel E:

Also beginning at a point on the north line of said Road \$19h at a point 1278.22 feet north and 1h03.h7 feet cast of the said southwest corner of section 17, and running thence east 21.78 feet; thence north 0h0 12: west 226.h1 feet; thence west 64.17 feet; thence south 0h0 12: East 112.h8 feet to the north line of said Road #1018; thence southeasterly along the northerly line of said roads, 130.0 feet, more or less,

Situate in King County, State of Washington.